


# 2006 - 07**ANNUAL PARKING REPORT**

**NETWORK MANAGEMENT SECTION CITY DEVELOPMENT AND** 



## **FOREWARD**

- 1. The City of York Council was formed as a result of Local Government reorganisation and came into being in April 1996. At that time it inherited the parking stock and practices of the former York City Council and those parts of Ryedale District, Selby District and Harrogate District Councils that were previously administered by those authorities within the boundary of the new council. All off street parking inherited was however located within the former York City council area. Also within this area was an extensive Residents Priority Parking scheme. Both were enforced by York City Council staff. Yellow line restrictions were enforced by the police.
- 2. The new council took advantage of the opportunity opened up by the 1991 Road Traffic Regulation Act and sought powers to take over all on street enforcement for the police. These powers the Decrimalisation of Enforcement Powers (DPE) came into effect on the 8 October 2000. Since that time all waiting restrictions within the administrative boundary of the city except for those on the A64 Trunk Road, have been enforced by City Council staff. These individuals also enforce on street permitted parking regulations including Residents Priority Parking areas and off street parking sites.
- 3. This is the first Annual Parking Report produced since the adoption of DPE and provides readers an overview of the activities of the service together with key service outcomes.

| 100 | NTENTS   |                             |
|-----|--|-----------------------------|
|     | Subject  | Page                        |
|     |  | No.                         |
| 1   | Introduction Notable achievements General  | <b>5</b><br><b>6</b><br>6   |
|     | Pay by Phone<br>Foss Bank  | 6<br>7<br>7                 |
|     | Protocols Parking Enforcement Service levels   | 7<br>7                      |
| 2   | Key Facts and Figures 2006/2007 Off Street Parking Capacities On Street Restrictions Management and Enforcement                                  | <b>9</b><br>9<br>9<br>10    |
| 3   | Financial Performance 2006/2007  Parking Services Income and Expenditure Distribution of 'balance to council funds' Residents Parking ( Respark) | <b>11</b><br>11<br>12<br>13 |
| 4   | Statistical Performance 2006/2007  On Street Penalty Charge notices (PCN's)  On Street PCN's  Enforcement of PCN's issued                        | <b>15</b><br>15<br>15       |
|     | Cancellations Written off and Paid at Discount rates PCN summary Objections and Representations recieved Staff                                   | 15<br>16<br>16<br>16        |
| 5   | Performance Indicators   | 18                          |

| LIST OF TABLES |  |            |  |  |
|----------------|--|------------|--|--|
| No.            | Contents   | Page<br>No |  |  |
| 1              | Off Street parking capacities                      | 9          |  |  |
| 2              | Total lengths of controlled on street restrictions | 9          |  |  |
| 3              | Number of Permits issued                           | 10         |  |  |
| 4              | Parking Budgets                                    | 11         |  |  |
| 5              | Allocation of parking derived income               | 13         |  |  |
| 6              | Respark account 2001/02 to 2006/07                 | 14         |  |  |
| 7              | Sickness Statistics by Parking Services team       | 15         |  |  |
| 8              | Performance Indicators                             | 19         |  |  |

| CHARTS |   |      |
|--------|---|------|
| No.    | Contents  | Page |
|        |   | No   |
| 1      | Parking Income                                    | 12   |
| 2      | Parking Expenditure                               | 12   |
| 3      | Notional Distribution of balance to council funds | 13   |
| 4      | Distribution Respark budget                       | 14   |

| <b>APPEND</b> | ICIES  |            |
|---------------|--|------------|
| No.           | Contents   | Page<br>No |
| Α             | PCN issue by car park  | 20         |
| В             | PCN issue for Off street parking contraventions                                      | 21         |
| С             | PCN issues in streets where permanent restrictions are in force for last three years | 22         |
| D             | PCN issue for On street parking contraventions                                       | 35         |
| Ε             | PCN cancellation reasons   | 36         |
| F             | PCN's issued, cancelled, written off and paid  | 39         |

### 1 INTRODUCTION

- 1. Decriminalised Parking Enforcement (DPE) was introduced across the whole of the City of York Council area on 8 October 2000. For reasons of safety and with the full agreement of the North Yorkshire Police, the Statutory Instrument granting these powers to the city council excluded the enforcement of the clearway regulations imposed on the A64 trunk road. These powers transferred responsibility for parking enforcement from the Police to the City Council and thus for the first time placed both the Order making and Order enforcing abilities within the same hands. The change was not accompanied by any alterations in any on or off street restrictions although every regulation was physically checked against the relevant Order for compliance.
- 2. Prior to the introduction of DPE all signing associated with any regulation that would be enforced by the city council was physically checked and where required any discrepancies rectified. All Residents Priority Parking (Respark) scheme signs were replaced so as to simplify enforcement under the 1991 Act powers.
- 3. The introduction of DPE also saw the rationalisation of the previous 368 'live' Traffic Regulation Orders into two comprehensive Orders, one covering moving traffic regulations and the other parking regulations. This simple system has been subsequently maintained with 'in year' changes being consolidated annually so as to retain a single document for each type of restriction.
- 4. Enforcement is carried out by city council staff and all administration associated with the service is also undertaken 'in-house'.
- 5. Enforcement is undertaken 7 days a week between 07.45 hours and 21.30 hours although occasional exercises may be mounted outside these times in respect of specific issues. Patrols are undertaken on foot and by motorcycle. The service has transport which is used to move Parking Attendants around from one patrol area to another. A 'Hot-Line' system is in operation which allows any individual to report a possible contravention to a dedicated free telephone number. The service is organised that any call received during normal duty hours is attended within a target time of 30 minutes from receipt of call.
- 6. This report gives statistics and analysis in respect of the period 1 April 2006 to 31 March 2007.

#### **NOTABLE ACHIEVEMENTS**

#### General

- 7. Conversion of the original enforcement service which had responsibility for enforcing solely off street parking and Respark areas into one that carried out the full range of enforcement duties was a significant undertaking. This was however delivered in record time with the entire DPE project taking a little over 8 months to achieve from start to finish, including the obtaining of the necessary statutory powers. The five North Yorkshire Police Traffic Wardens allocated to duty in York were absorbed under TUPE regulations although of these 3 elected immediately prior to transfer to move out of the enforcement service entirely. Even with the addition of the then two Traffic Wardens the establishment had to be substantially increased with some eight extra staff being recruited and trained.
- 8. Subsequently the enforcement service has been reorganised into four teams each led by a Team Leader so a to provide a more responsive and flexible system. All patrol staff are equipped with their own dedicated radios, handheld data-loggers and printers.
- 9. In a similar fashion the 'in-house' administration team was expanded from that in place pre DPE and which simply dealt with off street parking and respark areas. There is a dedicated representations team led by a Representations Officer who deal exclusively with formal challenges to the issue of a Penalty Charge Notice (PCN).

### Pay by Phone

- 10. The ability to pay by mobile phone was introduced in November 2005. This service covers off street Pay and Display parking areas and is operated by a contractor- Verrus on behalf of the council. Pre registration prior to use is not necessary and customers can pay or top up their parking fee from any convenient location. Customers can elect to be reminded by text message when their paid for parking is about to expire.
- 11. The scheme has proved to be trouble free and extremely popular with close to 4% of all parking payments now being received from Pay by Phone customers. This proportion is continuing to increase as more and more customers recognize the great convenience that it offers.
- 12. Patrol staff undertake enforcement using Blackberry units a mobile form of internet connection similar to a large mobile phone. Paid for vehicle registration numbers are accessible to the Attendant who can then issue a PCN to any vehicle not on the database or displaying a ticket in the windscreen. The Blackberry units also double as a

mobile phone and provide additional personal security (along with their radio) for Attendants whilst working alone.

#### **Foss Bank**

- 13. This multi story car park was significantly underused and as a consequence was suffering from antisocial behaviour further reducing customer use. Two initiatives introduced on the 1 April 2006 have substantially increased use and with it eliminated the previous anti social behaviour issues. Ten parking spaces have been allocated on a contract parking basis to North Yorkshire Police for use by their police training unit based at the nearby University of St John. This arrangement means that there are trained and in training police officers constantly coming and going throughout the day.
- 14. The parking charges were also reduced to a flat rate of 70p per hour for any period of use within the opening hours. After a slow start trade has increased to such an extent that the site is now very popular and has on occasions to display 'Full' signs. There is no evidence that the use has reduced the use of any other city council operated car park.

#### **Protocols**

- 15. Parking services employs a significant number of people all of whom are required to undergo extensive training both on and off the job. Whilst this programme has been instrumental in ensuring a professional approach to the delivery of the service there were still variations in approach between different officers leading to variation in actions taken in similar circumstances by different individuals. This difficulty has been addressed by the introduction of two Protocols. One deals with the process of enforcement and the other the handling of appeals (ie informal objections to the issue of a PCN). Both documents were developed actively with the full cooperation of staff and were operated on a trial basis prior to being adopted fully on the 1 April 2007.
- 16. Member approval to the publication of these Protocols on the council's web site is being sought so that customers can directly access the information. It is hoped that such a move will increase the transparency of the service and help to dispel some of the anti parking attitudes present within the media and in some members of the public.

## **Enforcement Service Level Agreement**

17. Parking Services have operated for a number of years under a series of actual and implied 'Customer Contracts'. These have sought to establish various levels of service that the customer can expect. It

became apparent during the course of 2006/7 that through the passage of time, budget alterations and the change in policy brought about by the change in political administration in May 2003 not to publish further or renew contracts, that it is not always clear what the service is intended to deliver. To remove any ambiguity a Service Level Agreement has been compiled. Member approval to the publication of this document on the council's web site is being sought so that customers can directly access the information.

## 2 KEY FACTS AND FIGURES

## Off street parking capacities

18. Table 1 below gives the current and historic number of spaces by car park operated by the council relative to when DPE was inaugurated.

Table 1

|               | Number of spaces |      |  |
|---------------|------------------|------|--|
| car park      | 2000             | 2006 |  |
| Foss Bank     | 338              | 316  |  |
| Esplanade     | 163              | 75   |  |
| Marygate      | 376              | 352  |  |
| St Georges    | 443              | 443  |  |
| Union Terrace | 246              | 216  |  |
| Nunnery Lane  | 200              | 193  |  |
| Bootham       | 100              | 100  |  |
| Shambles      | 275              | 269  |  |
| Haymarket     | 110              | 102  |  |
| Monkbar       | 247              | 243  |  |
| Kent Street   | 374              | 374  |  |
| Castle        | 320              | 318  |  |
| Piccadilly    | 290              | 287  |  |
| Peel Street   | 77               | 77   |  |
| Castle Mills  | 73               | 73   |  |
| Heworth Green | 400              | 0    |  |
| Toft Green    | 57               | 0    |  |
| Tanner Row    | 255              | 0    |  |

TOTALS 4344 3438

#### **On Street restrictions**

19. Table 2 gives the total length of controlled on street restrictions in 2006/07

Table 2

| Respark |                              | (m)    |
|---------|------------------------------|--------|
|         | Length of 10 minute bays     | 19,939 |
|         | Length of 30 minute bays     | 176    |
|         | Length of 60 minute bays     | 5,464  |
|         | Length of 120 minute bays    | 898    |
|         | Length of prohibited waiting | 73,241 |
|         | Totals                       | 99,719 |
|         |                              |        |

| Other |                    |         |         |
|-------|--------------------|---------|---------|
|       | Length of prohibit | 167,083 |         |
|       | Length of Pay & [  | 823     |         |
|       | Totals             |         | 167,906 |
|       |                    |         |         |
|       | Grand totals       | 267,626 | ;       |

20. Table 3 gives the number of permits issued in 2006/07

Table 3

| Respark |                     |         |
|---------|---------------------|---------|
|         | Household and other | 5,526   |
|         | Visitor             | 194,000 |
| Other   |                     |         |
|         | Car parks           | 129     |
|         |                     |         |

### **Management and Enforcement**

During the period covered by this report, 24 Parking Attendants were deployed with a normal presence of between 4 and 7 officers on duty at any one time. In addition 3 car park attendants were employed to provide a permanent presence in Shambles car park (due to its Pay of Exit system) and 4 cash collectors were in post. A total of 23,418 Penalty Charge Notices (PCNs) were issued, 15,004 on-street and 8,414 in car parks.

# 3 FINANCIAL PERFORMANCE 2006/07

# Parking Services budget

22. Table 4 below gives a breakdown of the Parking Budgets and year end outturn.

Table 4

| INCOME (Gross)          | Budget     | Outturn    |
|-------------------------|------------|------------|
|                         | £          |            |
| Residents Parking       | -558,950   | -580,494   |
| Short Stay Car Parks    | -2,042,270 | -2,122,113 |
| Standard Stay Car Parks | -3,781,950 | -3,853,895 |
| Coach Parks             | -44,000    | -40,592    |
| Penalty Charges         | -762,860   | -658,950   |
| On Street               | -474,800   | -512,704   |
| Season Tickets & Passes | -140,430   | -121,309   |
| Other Services          | -13,680    | -15,722    |
| Total                   | -7,818,940 | -7,905,780 |
|                         |            |            |
|                         |            |            |
| EXPENDITURE (Gross)     |            |            |
|                         |            |            |
| Enforcement             | 839,620    | 816,150    |
| Administration          | 671,000    | 654,731    |
| Security                | 287,760    | 273,868    |
| Car Park Expenditure    | 2,270,510  | 2,223,932  |
| Respark New Schemes     | 13,000     | 12,310     |
|                         | 4,081,890  | 3,980,991  |
| Respark K081            | 19,190     | 13,811     |
| Total                   | 4,101,080  | 3,994,802  |
|                         |            |            |
| Balance to council fund | -3,717,860 | -3,910,977 |

23. The out turn position is shown diagrammatically in the two charts below:

Chart 1 - Income

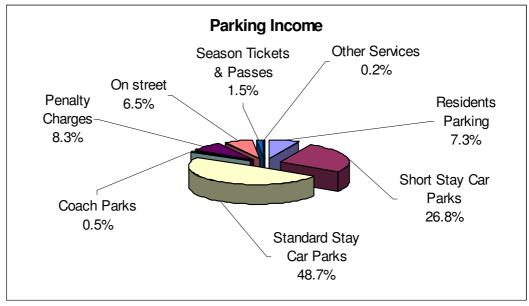
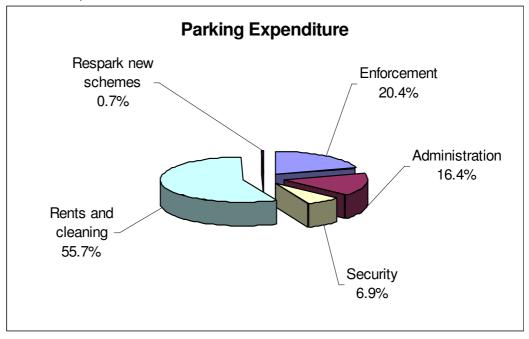


Chart 2 - Expenditure



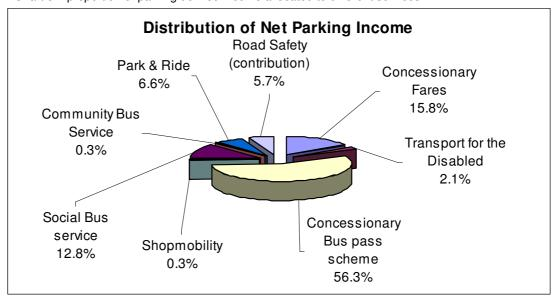
#### Distribution of balance to council fund

The balance to the council fund (of £3,910,977) was £193,117 (or 5.19%) higher than budgeted. This balance as is required by law, was used to deliver Transport related services. Whilst there is no direct financial connection as such (as in reality the balance effectively means that income does not have to be raised from elsewhere – such as the council tax) the vast majority of this was spent on supporting public transport within the city. To replace the nett income received as a result of the parking trading account the council tax for the city would need to increase by some 8%. Table 5 and Chart 3 below show how this surplus was used in 2006/07.

Table 5 – Allocation of parking derived income

| Concessionary Fares           | £618,210   |
|-------------------------------|------------|
| Transport for the Disabled    | £83,888    |
| Concessionary Bus pass scheme | £2,201,955 |
| Shopmobility                  | £13,200    |
| Social Bus service            | £499,484   |
| Community Bus Service         | £11,576    |
| Park & Ride                   | £257,960   |
| Road Safety (contribution)    | £224,704   |
| TOTAL                         | £3,910,977 |

Chart 3 – proportion of parking derived income allocated to different services



#### Residents Parking (Respark)

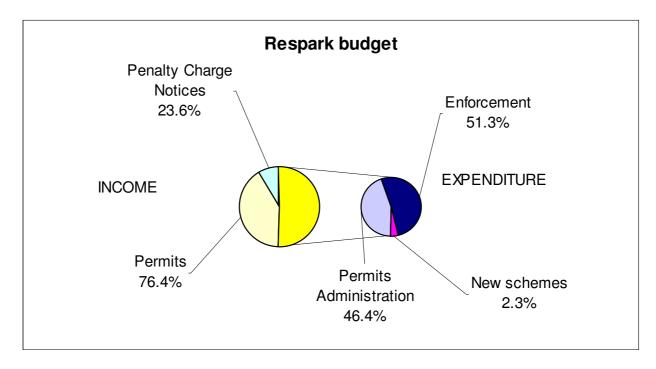
25. The Council has a long standing Policy in connection with its Residents parking operation. This policy requires the service to be operated in such a way that it does not result in a cost falling upon the general charge-payers of the city. All expenditure in connection with the service must therefore be balanced by income derived from the sale of permits and Penalty Charge Notices issued. Table 6 below gives the Income and Expenditure on the Respark account since October 2000 – the date upon which the council incurred additional expenditure as a result of taking over the enforcement of yellow lines within Respark areas from the police, but also was able to keep any Penalty Charges that were paid.

Table 6

| Respark |               |         |         |         |         |         |         |
|---------|---------------|---------|---------|---------|---------|---------|---------|
| -       |               | 2001/02 | 2002/03 | 2003/04 | 2004/05 | 2005/06 | 2006/07 |
|         |               | £k      | £k      | £k      | £k      | £k      | £k      |
|         | Income        |         |         |         |         |         |         |
|         | Permits       | 245     | 270     | 283     | 430     | 456     | 580     |
|         | PCN's         | 115     | 134     | 135     | 132     | 141     | 119     |
|         |               |         |         |         |         |         |         |
|         | Expenditure   |         |         |         |         |         |         |
|         | Permits Admin | 186     | 208     | 221     | 258     | 278     | 313     |
|         | Other         | 233     | 250     | 283     | 285     | 307     | 359     |
|         | New schemes   |         |         |         | 14      | 14      | 26      |
|         |               |         |         |         |         |         |         |
|         | Balance       | -59     | -54     | -86     | 5       | -2      | 1       |

26. Chart 4 below shows diagrammatically how the income and expenditure was distributed in 2006/07

Chart 4 distribution of expenditure and income 2006/07



## 4 STATISTICAL PERFORMANCE 2006/07

#### Off Street Penalty Charge Notices (PCN's)

- 27. A total of 8,414 PCN's were issued within city council car parks in 2006/07. This is down on 2005/6 when a total of 10,702 were issued and down on 2004/05 with a total of 12,497. In all three years the highest volume of PCN's were issued for offences committed in Castle car park.
- 28. Just over 49% of all PCN's issued were for parking after expiry of the paid for time with 35% being for parking without a valid ticket. It is of concern that just under 3.5% of the PCN's issued concerned persons parking in marked disabled persons bays without displaying a valid Disabled Persons badge.
- 29. Appendix A give the full car park by car park breakdown with Appendix B providing information about the reasons for the issue of a PCN.

#### On Street PCN's

- 30. A total of 15,004 PCN's were issued during 2006/07 in respect of onstreet offences. This again is lower than in 2005/06 (17,765) and lower than in 2004/05 (16,261). The highest number of penalty charge notices were issued in North Street and Piccadilly.
- 31. Close to 45% of the offences in 2006/07 were concerning the contravention of waiting or loading restrictions with 31% being for contraventions of Resident parking regulations.
- 32. Appendix C gives a street by street breakdown of the PCN's issued in each of the three years with Appendix D providing information about the reasons for the issue of a PCN. T

#### **Enforcement of PCN's issued**

#### Cancellations

33. 22.1% (5,191) of all issued PCN's were cancelled in 2006/07. Of these the majority reason was due to the councils long standing policy of giving offenders a 'second chance' with respect to some offences. Customers who failed to display a permit that they had been issued with, failed to display a Disabled Persons Badge that they were issued with and entitled to use, or had purchased a Pay and Display Ticket but had failed to display it, were, if such failure was the first offence, warned about their future actions and the PCN cancelled. This category of cancellation amounted to 2700 PCN's or 52% of those cancelled.

- 34. 160 PCN's (3% of those cancelled) related to foreign vehicles but a substantial 832 (16%) concerned vehicles where the DVLA were unable to establish the owner.
- 35. Only three PCN's have resulted in an appeal to the National Parking Adjudication Service(NPAS) and decisions are awaited from the adjudicators for all of these cases.
- 36. Appendix E gives the break down of cancellation reasons in detail.

#### Written off and paid at the Discount rate

- 37. A total of 66 of those PCN's issued in 2006/07 have been written off as being un-recoverable after taking the full legal action available to the council to pursue a debtor. This situation usually occurs when the individual concerned has insufficient assets to meet the costs of their debt and arrangements cannot be made for instalment payments or the debtor cannot be traced by bailiffs acting on the council's behalf.
- 38. 13,283 PCN's were paid at the £30 discount rate.
- 39. Appendix F gives a full breakdown by month of PCN's issued, cancelled, written off and paid at the discount rate.

### **PCN** summary

40. The breakdown of PCN's issued in 2006/07 is given in Table 6 below:

| Table 6                  |        |        |
|--------------------------|--------|--------|
| No of PCN's issued       | 23,418 |        |
| No of PCN's cancelled    | 5191   |        |
| First offences           |        | 2,700  |
| Other                    |        | 2,491  |
| No written off           | 66     |        |
| No. of PCN's Paid        | 16,031 |        |
| No paid at discount rate |        | 13,283 |
| No paid at other rates   |        | 2,748  |
| No. still being pursued  | 2,130  |        |

#### Objections and representations received

41. An objection is an informal challenge to the council about the issue of a PCN. A representation is a formal challenge in accordance with the 1991 Road Traffic Act to the issue of a PCN. Only when a representation is rejected may a motorist appeal to the National Parking Adjudication Service (NPAS) for an independent decision. The grounds upon which a representation may be made are limited by law but any representations or objections that are received will be

- considered fully, reasonably and in accordance with the council's appeal protocols.
- 42. In the year 2006/07 the council dealt with a total of 6,954 objections and 2,349 representations. This meant that over 32% of all PCN's issued resulted in some form of a challenge against issue. A representation usually results from the rejection of an initial objection but this is not always the case and about a quarter of representations are made without any previous correspondence having been received.
- 43. On average each objection generated just under 2.5 items of correspondence between the customer and the council.
- 44. Of the 2,349 representations only 3 reached the point of a case before NPAS. Decisions are awaited in all three cases.

#### Staff

- 45. During the period Parking Services suffered from a number of long term absences and a high level of short term sickness. These combined had the effect of reducing the effective strength of the teams at times to seriously low levels. In the period around Christmas 2006 the effective strength of the enforcement team was reduced from 24 to just 10 through illness. Sickness in that team combined with holidays also reduced the number of Attendants on shift on occasions to just three.
- 46. Table 7 below gives the sickness statistics for each team within Parking Services.

Table 7

| Team            | Establishment | Number of<br>days lost<br>through<br>sickness<br>2006/07 | Average<br>loss per<br>person |
|-----------------|---------------|--|-------------------------------|
| Management      | 3             | 77   | 25.67                         |
| Enforcement     | 24            | 571.34   | 23.81                         |
| Car Park        | З             | 14   | 4.67                          |
| Attendants      |               |  |                               |
| Cash Collection | 4             | 132.11   | 33.03                         |
| Administration  | 12            | 43.21  | 3.6                           |
| Representations | 3             | 7  | 2.33                          |
| Maintenance     | 1             | 0  | 0                             |
| Total           | 50            | 844.66   | 16.89#                        |

<sup>#</sup> this is NOT the sum of the individual teams but the total number of days lost taken over the whole of the Parking Services establishment

- 47. In the reporting period there were 26 instances of staff being away from duty (in one sickness incident) for more than seven days. This involved 16 individuals (1 in Management, 11 in Enforcement, three in Cash collection and one in Car Park Attendants). Seven of the long term absences involved staff undergoing operations. Two of the absences involved stress.
- 48. There were 11 incidents reported during the year of serious verbal abuse or physical assaults, all involving members of the Enforcement team.

# 5 PERFORMANCE INDICATORS 2006/07

49. The service performance against Performance Indicators and targets was as given in Table 8.

Table 8

| Performance Indicator                  | Target                 | Actual            |
|--|------------------------|-------------------|
| Letters responded to within 10 days    | 95%                    | 87%               |
| % of PCNs that resulted in an appeal   | 0%                     | 0.029%            |
| to NPAS                                |                        |                   |
| % of budget income received            | 100%                   | 101.1%            |
| % of budget expenditure spent          | 100%                   | 97.53             |
| % of hotline calls responded to with   | 100%                   | 89.6%             |
| 30 minutes                             |                        |                   |
| Patrol Targets                         |                        |                   |
| Residents Parking areas                | 3 per week per         | 3.6 per week      |
|  | street                 | per street        |
| Prohibited waiting (Inner York- within | 3 per week per         | 3.1 per week      |
| 1 mile of Centre)                      | street                 | per street        |
| Prohibited waiting                     | 2 per week per         | 1.8 per week      |
| (Outer York – remainder of City)       | street                 | per street        |
| Loading bans                           | 6 per week per         | 6.2 per week      |
|  | street                 | per street        |
| On Street Specific Marked Bays e.g.    | 4 per week per         | 4.3 per week      |
| Disabled, Taxi, Police, & Bus Stop     | bay                    | per bay           |
| Clearways                              | 0.01.1                 | 0.4. 0.1. 1       |
| School No Stopping Areas               | 2 Schools per          | 2.4 Schools       |
|  | week during term time. | per week          |
|  | term time.             | during term time. |
| Limited waiting On Street              | 2 per week per         | 1.9 per week      |
| Limited Walting On Street              | street                 | per street        |
| Clearways                              | 1 per week per         | 1 per week        |
| Olcaiways                              | street                 | per street        |
| On Street Pay and Display              | 5 per week per         | 5.4 per week      |
| 2 2 300 . a, and Biopia,               | street                 | per street        |
| Off Street Pay and Display             | 7 per week per         | 7.2 per week      |
|  | car park (at           | per car park      |
|  | least one visit        | (at least one     |
|  | per day)               | visit per day)    |

# **PCN Issued by Car Park**

|                            | 2004/05 | 2005/06 | 2006/07 | TOTALS |
|----------------------------|---------|---------|---------|--------|
| CASTLE CAR PARK            | 3528    | 3364    | 2892    | 9784   |
| UNION TERRACE CAR PARK     | 1462    | 1044    | 824     | 3330   |
| BOOTHAM ROW CAR PARK       | 1322    | 936     | 643     | 2901   |
| NUNNERY LANE CAR PARK      | 971     | 904     | 636     | 2511   |
| MONK BAR CAR PARK          | 1200    | 695     | 563     | 2458   |
| PICCADILLY CAR PARK        | 793     | 797     | 677     | 2267   |
| MARYGATE CAR PARK          | 1043    | 622     | 448     | 2113   |
| ST GEORGES FIELD CAR PARK  | 492     | 544     | 275     | 1311   |
| ST LEONARDS PLACE CAR PARK | 449     | 516     | 290     | 1255   |
| ESPLANADE CAR PARK         | 308     | 351     | 221     | 880    |
| BISHOPTHORPE ROAD CAR PARK | 221     | 241     | 115     | 577    |
| PEEL STREET CAR PARK       | 165     | 164     | 145     | 474    |
| FOSS BANK CAR PARK         | 154     | 117     | 184     | 455    |
| HAYMARKET CAR PARK         | 90      | 95      | 136     | 321    |
| UNION TERRACE COACH PARK   | 96      | 88      | 89      | 273    |
| KENT STREET CAR PARK       | 76      | 58      | 60      | 194    |
| CASTLE MILLS CAR PARK      | 22      | 72      | 50      | 144    |
| ROWNTREE PARK CAR PARK     | 0       | 20      | 29      | 49     |
| BARBICAN CAR PARK          | 73      | 1       | 0       | 74     |
| GRIMSTON PARK & RIDE       | 0       | 22      | 39      | 61     |
| KENT STREET COACH PARK     | 21      | 19      | 21      | 61     |
| RAWCLIFFE PARK & RIDE      | 0       | 7       | 43      | 50     |
| ASKHAM BAR PARK & RIDE     | 0       | 13      | 19      | 32     |
| EAST PARADE CAR PARK       | 11      | 10      | 6       | 27     |
| MONKS CROSS PARK & RIDE    | 0       | 2       | 9       | 11     |
|                            |         |         |         |        |
| TOTALS                     | 12497   | 10702   | 8414    | 31613  |

## **APPENDIX B**

# PCN's Issued for Off-Street Parking Contraventions 2006-07

|  | Total |
|--|-------|
| 73 Parked without payment of the parking charge  | 466   |
| 80 Parked for longer than the maximum period permitted                                     | 0     |
| 81 Parked in a restricted area in a car park   | 11    |
| 82 Parked after the expiry of paid for time  | 4150  |
| 83 Parked in a car park without clearly displaying a valid pay and display ticket          | 2537  |
| 84 Parked with additional payment made to extend the stay beyond time first purchased      | 1     |
| 85 Parked in a permit bay without clearly displaying a valid permit                        | 178   |
| 86 Parked beyond the bay markings  | 468   |
| 87 Parked in a disabled person's space without clearly displaying a valid disabled badge   | 291   |
| 89 Vehicle parked exceeds maximum weight and/or height and/or length permitted in the area | 0     |
| 90 Returned within one hour of leaving a bay or space in a car park                        | 0     |
| 91 Parked in a car park or area not designated for that class of vehicle                   | 197   |
| 92 Parked causing an obstruction   | 4     |
| 93 Parked in car park when closed  | 82    |
| 95 Parked in a parking place for a purpose other than the purpose for the parking place    | 29    |
| TOTALS   | 8414  |

# PCN's Issued in Streets where permanent restrictions were in place

|                                       | 2004/05 | 2005/06 | 2006/07       |
|---------------------------------------|---------|---------|---------------|
| ABBEY STREET                          | 4       | 1       | 0             |
| ABBOT STREET                          | 18      | 19      | 26            |
| ABBOTSFORD ROAD                       | 3       | 0       | 2             |
| ACOMB PRIMARY SCHOOL SERVICE ROAD     | 1       | 0       | 0             |
| ACOMB RD/POPPLETON RD LINK            | 0       | 1       | 0             |
| ACOMB ROAD                            | 17      | 15      | 13            |
| ACOMB ROAD - LINK ROAD                | 0       | 1       | 0             |
| ACOMB ROAD-SERVICE ROAD               | 0       | 3       | 1             |
| AGAR STREET                           | 20      | 27      | 18            |
| ALBEMARLE ROAD                        | 5       | 19      | 8             |
| ALBERT STREET/AVON HOUSE SERVICE ROAD | 0       | 1       | 1             |
| ALBERT STREET                         | 26      | 44      | 35            |
| ALBION STREET                         | 9       | 8       | 7             |
| ALCELINA COURT                        | 2       | 0       | 1             |
| ALDRETH GROVE                         | 2       | 1       | 0             |
| ALDWARK                               | 17      | 23      | <u> 17</u>    |
| ALMA TERRACE                          | 0       | 7       | 7             |
| ALMERY TERRACE                        | 1       | 6       | 2             |
| ALNE TERRACE                          | 1       | 13      | 1             |
| AMBER STREET                          | 33      | 24      | 27            |
| AMBROSE STREET                        | 1       | 3       | 0             |
| AMY JOHNSON WAY                       | 1       | 2       | 0             |
| ANCRESS WALK                          | 8<br>10 | 10<br>4 | 9             |
| AND CORE                              | 16      | 14      | <u>o</u><br>7 |
| ANNE STREET APOLLO COURT              | 0       | 2       | 3             |
| APOLLO STREET                         | 2       | 1       | <u></u>       |
| APPLETON ROAD - BISHOPTHORPE          | 1       | 0       | 0             |
| AVENUE ROAD                           | 23      | 4       | 18            |
| AVENUE TERRACE                        | 29      | 35      | 24            |
| BACK LANE                             | 0       | 1       | 0             |
| BACK SWINEGATE                        | 48      | 51      | 114           |
| BACKHOUSE STREET                      | 15      | 11      | 5             |
| BAILE HILL TERRACE                    | 9       | 5       | 7             |
| BALMORAL TERRACE                      | 0       | 2       | 0             |
| BAR LANE                              | 60      | 48      | 29            |
| BARBICAN ROAD                         | 3       | 0       | 1             |
| BARTLE GARTH                          | 10      | 4       | 6             |
| BEACONSFIELD STREET                   | 27      | 34      | 18            |
| BECKFIELD LANE                        | 0       | 1       | 0             |
| BEDERN                                | 11      | 9       | 10            |
| BEECH AVENUE                          | 2       | 4       | 1             |
| BEECH GROVE                           | 3       | 28      | 11            |
| BELGRAVE STREET                       | 1       | 36      | 11            |
| BELLE VUE STREET                      | 11      | 5       | 2             |
| BELLE VUE TERRACE                     | 8       | 5       | 1             |

|                                      | 2004/05 | 2005/06 | 2006/07 |
|--------------------------------------|---------|---------|---------|
| BERKELEY TERRACE                     | 4       | 18      | 10      |
| BEWLAY STREET                        | 5       | 17      | 14      |
| BISHOPGATE STREET                    | 0       | 1       | 0       |
| BISHOPGATE STREET SLIP ROAD          | 1       | 0       | 0       |
| BISHOPHILL JUNIOR                    | 16      | 13      | 6       |
| BISHOPHILL SENIOR                    | 103     | 74      | 62      |
| BISHOPTHORPE ROAD                    | 14      | 33      | 8       |
| BLAKE STREET                         | 190     | 277     | 217     |
| BLOSSOM STREET                       | 39      | 47      | 23      |
| BLUE BRIDGE LANE                     | 1       | 11      | 6       |
| BOOTHAM CRESCENT                     | 90      | 50      | 48      |
| BOOTHAM                              | 17      | 17      | 13      |
| BOOTHAM ROW                          | 11      | 13      | 2       |
| BOOTHAM SQUARE                       | 10      | 5       | 1       |
| BOOTHAM TERRACE                      | 59      | 33      | 41      |
| BOROUGHBRIDGE ROAD                   | 3       | 25      | 6       |
| BOWLING GREEN LANE                   | 10      | 1       | 13      |
| BRIDGE LANE                          | 0       | 0       | 1       |
| BRIDGE STREET                        | 2       | 7       | 2       |
| BRIGGS STREET                        | 13      | 54      | 33      |
| BRINKWORTH TERRACE                   | 0       | 21      | 11      |
| BROADWAY                             | 0       | 2       | 2       |
| BROADWAY WEST                        | 2       | 1       | 0       |
| BROOK STREET                         | 29      | 5       | 6       |
| BROWNLOW STREET                      | 60      | 31      | 54      |
| BUCKINGHAM STREET                    | 84      | 75      | 74      |
| BULL LANE (OFF LAWRENCE ST)          | 3       | 4       | 0       |
| BULL LANE(OFF EAST PARADE)           | 0       | 3       | 0       |
| BURTON GREEN                         | 1       | 0       | 2       |
| BURTON STONE LANE                    | 19      | 3       | 5       |
| BUTCHER TERRACE                      | 2       | 4       | 0       |
| CAMBRIDGE STREET                     | 43      | 40      | 14      |
| CAMBRIDGE STREET SERVICE ROAD        | 2       | 0       | 0       |
| CAREY STREET                         | 2       | 8       | 4       |
| CARL STREET                          | 0       | 1       | 0       |
| CARLETON STREET                      | 2       | 50      | 13      |
| CARLETON STREET/CARLISLE STREET LINK | 0       | 0       | 1       |
| CARLISLE STREET                      | 0       | 6       | 0       |
| CARMELITE STREET                     | 57      | 71      | 90      |
| CARR LANE                            | 28      | 29      | 19      |
| CASTLEGATE                           | 158     | 182     | 151     |
| CECILIA PLACE                        | 7       | 10      | 8       |
| CEMETERY ROAD                        | 25      | 42      | 15      |
| CENTURION WAY                        | 1       | 2       | 0       |
| CHALONERS RD                         | 0       | 0       | 2       |
| CHAPEL ROW                           | 13      | 5       | 6       |
| CHARLTON STREET                      | 20      | 17      | 14      |
| CHATSWORTH TERRACE                   | 0       | 3       | 5       |
| CHAUCER STREET                       | 0       | 8       | 3       |

|                    | 2004/05 | 2005/06 | 2006/07 |
|--------------------|---------|---------|---------|
| CHERRY LANE        | 0       | 1       | 0       |
| CHERRY STREET      | 18      | 13      | 1       |
| CHURCH LANE        | 4       | 4       | 17      |
| CHURCH STREET      | 20      | 16      | 38      |
| CINDER LANE        | 1       | 0       | 0       |
| CLAREMONT TERRACE  | 71      | 51      | 47      |
| CLARENCE STREET    | 4       | 7       | 3       |
| CLARENDONS COURT   | 0       | 1       | 0       |
| CLEMENT STREET     | 10      | 6       | 5       |
| CLEMENTHORPE       | 5       | 11      | 20      |
| CLIFFORD STREET    | 20      | 25      | 13      |
| CLIFTON            | 48      | 73      | 57      |
| CLIFTON GREEN      | 5       | 15      | 1       |
| CLOISTERS WALK     | 3       | 7       | 14      |
| COLE STREET        | 10      | 4       | 3       |
| COLENSO STREET     | 4       | 4       | 8       |
| COLLEGE STREET     | 56      | 62      | 51      |
| COLLIERGATE        | 19      | 34      | 58      |
| COMPTON STREET     | 1       | 0       | 8       |
| CONEY STREET       | 85      | 126     | 81      |
| COPPERGATE         | 4       | 3       | 6       |
| CORNLANDS ROAD     | 0       | 0       | 8       |
| CROMWELL ROAD      | 114     | 53      | 70      |
| CROSS STREET       | 0       | 7       | 9       |
| CROSSWAYS          | 1       | 0       | 0       |
| CUMBERLAND ST      | 102     | 120     | 96      |
| CUSTANCE WALK      | 5       | 2       | 13      |
| CYGNET STREET      | 9       | 8       | 8       |
| DALE STREET        | 35      | 36      | 25      |
| DALES LANE         | 8       | 1       | 5       |
| DALGUISE GROVE     | 2       | 3       | 3       |
| DALTON TERRACE     | 9       | 8       | 5       |
| DANESFORT AVENUE   | 0       | 5       | 0       |
| DARNBOROUGH STREET | 10      | 16      | 5       |
| DAVYGATE           | 385     | 827     | 280     |
| DAYSFOOT COURT     | 1       | 6       | 2       |
| DE GREY STREET     | 32      | 19      | 15      |
| DE GREY TERRACE    | 24      | 24      | 9       |
| DEANGATE           | 96      | 137     | 109     |
| DEL PYKE           | 25      | 23      | 21      |
| DELWOOD - FULFORD  | 0       | 1       | 0       |
| DENNIS STREET      | 75      | 60      | 50      |
| DENNISON STREET    | 27      | 6       | 15      |
| DEWSBURY TERRACE   | 26      | 20      | 26      |
| DIAMOND STREET     | 15      | 32      | 19      |
| DIXONS YARD        | 30      | 37      | 50      |
| DODGSON TERRACE    | 1       | 3       | 1       |
| DODSWORTH AVENUE   | 2       | 4       | 0       |
| DOVE STREET        | 3       | 5       | 14      |

|                       | 2004/05 | 2005/06 | 2006/07 |
|-----------------------|---------|---------|---------|
| DRAKE STREET          | 5       | 5       | 4       |
| DRIFFIELD TERRACE     | 32      | 42      | 40      |
| DUDLEY STREET         | 11      | 7       | 14      |
| DUNCOMBE PLACE        | 314     | 368     | 281     |
| DUNDAS STREET         | 62      | 45      | 77      |
| EARLE STREET          | 9       | 9       | 5       |
| EASON VIEW            | 0       | 0       | 1       |
| EAST MOUNT ROAD       | 67      | 38      | 47      |
| EAST PARADE           | 33      | 40      | 18      |
| EBOR STREET           | 30      | 30      | 19      |
| ELDON STREET          | 93      | 69      | 105     |
| ELDON TERRACE         | 31      | 27      | 22      |
| ELIOT COURT - FULFORD | 1       | 1       | 0       |
| ELVINGTON TERRACE     | 0       | 17      | 3       |
| EMERALD STREET        | 13      | 13      | 16      |
| EMMERSON STREET       | 5       | 11      | 5       |
| ENFIELD CRESCENT      | 6       | 8       | 7       |
| ESCRICK STREET        | 9       | 1       | 4       |
| EXHIBITION SQUARE     | 9       | 7       | 6       |
| FABER STREET          | 15      | 14      | 28      |
| FAIRFAX STREET        | 37      | 42      | 40      |
| FALCONER STREET       | 24      | 19      | 4       |
| FALKLAND STREET       | 3       | 1       | 6       |
| FAWCETT STREET        | 40      | 36      | 12      |
| FEASEGATE             | 18      | 11      | 13      |
| FENWICK STREET        | 4       | 2       | 8       |
| FERN STREET           | 4       | 2       | 2       |
| FETTER LANE           | 184     | 186     | 135     |
| FEVERSHAM CRESCENT    | 29      | 27      | 24      |
| FEWSTER WAY           | 9       | 9       | 2       |
| FIELD LANE            | 3       | 15      | 0       |
| FIFTH AVENUE          | 2       | 3       |         |
| FILEY TERRACE         | 5       | 1       | 5       |
| FINKLE STREET         | 0       | 2       | 1       |
| FISHERGATE            | 59      | 120     | 53      |
| FITZROY TERRACE       | 0       | 1       | 0       |
| FOSS BANK             | 0       | 1       | 0       |
| FOSS ISLANDS ROAD     | 25      | 17      | 27      |
| FOSSGATE              | 96      | 227     | 292     |
| FOSSWAY               | 2       | 6       | 1       |
| FOUNTAYNE STREET      | 92      | 93      | 64      |
| FOURTH AVENUE         | 0       | 1       | 0       |
| FOXWOOD LANE          | 1       | 0       | 0       |
| FRANCES STREET        | 0       | 6       | 1       |
| FREDERIC STREET       | 16      | 10      | 11      |
| FRONT STREET          | 56      | 97      | 115     |
| FULFORD CROSS         | 1       | 0       | 1       |
| FULFORD ROAD          | 24      | 26      | 7       |
| GALE LANE             | 0       | 10      | 0       |

|  | 2004/05 | 2005/06 | 2006/07 |
|--|---------|---------|---------|
| GARDEN PLACE                             | 25      | 36      | 39      |
| GARDEN STREET                            | 65      | 40      | 63      |
| GARDEN STREET SERVICE ROAD               | 0       | 2       | 1       |
| GARFIELD TERRACE                         | 1       | 5       | 1       |
| GARTH TERRACE                            | 8       | 0       | 1       |
| GEORGE CAYLEY DRIVE                      | 2       | 3       | 0       |
| GEORGE COURT                             | 2       | 6       | 2       |
| GEORGE HUDSON STREET                     | 2       | 2       | 0       |
| GEORGE STREET                            | 84      | 109     | 76      |
| GILLAMOOR AVENUE                         | 0       | 0       | 1       |
| GILLYGATE                                | 24      | 22      | 11      |
| GLADSTONE STREET - ACOMB                 | 2       | 18      | 6       |
| GLADSTONE STREET - HUNTINGTON ROAD       | 10      | 3       | 6       |
| GLEN AVENUE                              | 16      | 14      | 10      |
| GLEN ROAD                                | 21      | 16      | 21      |
| GOODRAMGATE                              | 157     | 254     | 256     |
| GORDON STREET                            | 8       | 7       | 1       |
| GRANARY COURT                            | 25      | 18      | 15      |
| GRANGE GARTH                             | 2       | 3       | 3       |
|  | 9       | 4       | 8       |
| GRANGE STREET                            | 1       | 0       | 0       |
| GRANTHAM DRIVE                           | 0       | 3       | 3       |
| GRANVILLE TERRACE                        | 0       | 2       | 3       |
| GRAPE LANE                               | 5       |         | 9       |
| GRAY STREET                              |         | 12      |         |
| GREEN DYKES LANE                         | 27      | 30      | 29      |
| GREEN LANE - ACOMB                       | 0       | 5       | 5       |
| GREEN LANE - CLIFTON                     | 0       | 2       | 0       |
| GREEN LANE TRAD EST SERVICE RD - CLIFTON | 2       | 0       | 0       |
| GREENCLIFFE DRIVE                        | 2       | 2       | 6       |
| GREENFIELDS                              | 0       | 0       | 2       |
| GROSVENOR ROAD                           | 19      | 34      | 33      |
| GROSVENOR TERRACE                        | 70      | 80      | 41      |
| GROVE VIEW                               | 0       | 0       | 3       |
| GROVES LANE                              | 1 1     | 1       | 2       |
| HALEY'S TERRACE                          | 5       | 26      | 10      |
| HALLFIELD ROAD                           | 0       | 6       | 0       |
| HAMBLETON AVENUE                         | 0       | 0       | 1       |
| HAMBLETON TERRACE                        | 7       | 50      | 62      |
| HAMILTON DRIVE                           | 0       | 2       | 0       |
| HAMILTON DRIVE EAST                      | 0       | 1       | 0       |
| HAMPDEN STREET                           | 31      | 27      | 26      |
| HANSOM PLACE                             | 11      | 9       | 6       |
| HARCOURT STREET                          | 16      | 13      | 5       |
| HAWTHORN GROVE                           | 8       | 6       | 4       |
| HAWTHORN STREET                          | 18      | 11      | 7       |
| HAXBY ROAD                               | 66      | 29      | 26      |
| HAXBY ROAD/ HAMBLETON TERRACE LINK       | 0       | 1       | 2       |
| HEBDEN RISE                              | 0       | 2       | 0       |

|  | 2004/05 | 2005/06 | 2006/07 |
|--|---------|---------|---------|
| HERBERT STREET                                 | 0       | 4       | 1       |
| HESLINGTON LANE - FULFORD                      | 3       | 9       | 3       |
| HESLINGTON ROAD                                | 3       | 19      | 5       |
| HESLINGTON ROAD PARK                           | 0       | 0       | 4       |
| HETHERTON STREET                               | 1       | 0       | 1       |
| HEWORTH GREEN                                  | 12      | 19      | 15      |
| HEWORTH HALL DRIVE                             | 1       | 1       | 1       |
| HEWORTH ROAD                                   | 24      | 22      | 5       |
| HEWORTH VILLAGE                                | 39      | 95      | 54      |
| HIGH NEWBIGGIN STREET                          | 1       | 0       | 0       |
| HIGH OUSEGATE                                  | 27      | 35      | 29      |
| HIGH PETERGATE                                 | 170     | 248     | 173     |
| HIGH PETERGATE/PRECENTOR'S COURT               | 0       | 0       | 1       |
| HIGHCLIFFE COURT                               | 2       | 1       | 3       |
| HOBGATE  | 0       | 1       | 0       |
| HOLGATE BRIDGE GARDENS                         | 0       | 4       | 0       |
| HOLGATE PARK DRIVE                             | 0       | 0       | 4       |
| HOLGATE ROAD                                   | 27      | 26      | 11      |
| HOPE STREET CUL DE SAC                         | 3       | 16      | 3       |
| HOPE STREET                                    | 41      | 37      | 17      |
| HORNER STREET                                  | 8       | 0       | 0       |
| HORSMAN AVENUE                                 | 14      | 13      | 8       |
| HOSPITAL FIELDS ROAD                           | 5       | 18      | 7       |
| HOWARD STREET                                  | 16      | 6       | 17      |
| HOWE HILL ROAD                                 | 0       | 1       | 0       |
| HOWE STREET                                    | 3       | 2       | 2       |
| HUBY COURT                                     | 4       | 0       | 0       |
| HUDSON STREET                                  | 0       | 0       | 4       |
| HULL ROAD                                      | 0       | 2       | 3       |
| HUNGATE (OFF THE STONEBOW)                     | 3       | 26      | 56      |
| HUNGATE (OFF ST SAVIOURGATE)                   | 53      | 40      | 42      |
| HUNT COURT                                     | 1       | 0       | 3       |
| HUNTERS WAY                                    | 0       | 1       | 0       |
| HUNTINGTON ROAD                                | 79      | 63      | 73      |
| HYRST GROVE                                    | 3       | 3       | 0       |
| INMAN TERRACE                                  | 3       | 11      | 7       |
| INNOVATION CLOSE - HESLINGTON                  | 4       | 2       | 2       |
| INNOVATION WAY - WESTERN SPINE RD - HESLINGTON | 1       | 0       | 0       |
| INNOVATION WAY - HESLINGTON                    | 22      | 65      | 35      |
| INTAKE LANE - DUNNINGTON                       | 1       | 0       | 0       |
| JACKSON STREET                                 | 26      | 10      | 15      |
| JAMES NICHOLSON LINK                           | 0       | 1       | 0       |
| JAMES STREET                                   | 3       | 12      | 7       |
| JEWBURY  | 0       | 0       | 3       |
| JOCKEY LANE - HUNTINGTON                       | 1       | 5       | 1       |
| JOHN STREET                                    | 1       | 0       | 0       |
| JUBILEE TERRACE                                | 1       | 0       | 7       |
| JULIA AVENUE - HUNTINGTON                      | 0       | 3       | 0       |

|   | 2004/05 | 2005/06 | 2006/07       |
|---|---------|---------|---------------|
| KATHRYN AVENUE - HUNTINGTON               | 2       | 32      | 9             |
| KILBURN ROAD                              | 0       | 1       | 2             |
| KING STREET                               | 178     | 252     | 196           |
| KING'S SQUARE                             | 21      | 37      | 28            |
| KING'S STAITH                             | 24      | 84      | 50            |
| KINGS STAITH UPPER                        | 7       | 41      | 81            |
| KNAVESMIRE ROAD                           | 0       | 1       | 0             |
| KYME STREET                               | 23      | 17      | 22            |
| LABURNUM GARTH                            | 1       | 0       | 0             |
| LANG AVENUE                               | 0       | 1       | 0             |
| LANSDOWNE TERRACE                         | 15      | 22      | 16            |
| LAVENDER GROVE                            | 0       | 1       | 5             |
| LAWRENCE STREET                           | 26      | 35      | 23            |
| LAYERTHORPE                               | 5       | 10      | 5             |
| LEAD MILL LANE                            | 237     | 142     | 157           |
| LEAKE STREET                              | 2       | 6       | 5             |
| LEEMAN ROAD                               | 1       | 3       | 1             |
| LENDAL                                    | 212     | 206     | 119           |
| LENDAL HILL                               | 1       | 9       | 9             |
| LIBRARY SQUARE                            | 94      | 148     | 100           |
| LINDLEY STREET                            | 1       | 5       | 6             |
| LITTLE STONEGATE                          | 36      | 46      | 54            |
| LIVINGSTONE STREET                        | 1       | 0       | 0             |
| LOCKWOOD STREET                           | 24      | 14      | 22            |
| LOCKWOOD STREET/WAVERLEY STREET LINK ROAD | 1       | 1       | 0             |
| LONG CLOSE LANE                           | 21      | 14      | 15            |
| LONGFIELD TERRACE                         | 8       | 4       | 9             |
| LORD MAYORS WALK                          | 304     | 208     | 224           |
| LOVELL STREET                             | 4       | 1       | 1             |
| LOW OUSEGATE                              | 4       | 11      | 13            |
| LOW PETERGATE                             | 9       | 25      | 46            |
| LOW POPPLETON LANE                        | 1       | 9       | 7             |
| LOWER DARNBOROUGH STREET                  | 9       | 12      | 6             |
| LOWER EBOR STREET                         | 0       | 4       | 5             |
| LOWER FRIARGATE                           | 102     | 144     | 122           |
| LOWER PRIORY STREET                       | 45      | 39      | 57            |
| LOWTHER COURT                             | 1       | 0       | 0             |
| LOWTHER STREET                            | 105     | 102     | 75            |
| LOWTHER TERRACE                           | 38      | 46      | 20            |
| LOWTHER TERRACE SERVICE ROAD              | 1       | 0       | 2             |
| MAIN STREET - FULFORD                     | 0       | 1       | 0             |
| MAIN STREET - HESLINGTON                  | 48      | 132     | 62            |
| MALTON ROAD                               | 10      | 4       | 0             |
| MALTON ROAD (A1036 - CLEARWAY)            | 1       | 0       | 0             |
| MALTON ROAD SERVICE RD                    | 9       | 29      | 24            |
| MANOR DRIVE                               | 0       | 0       | 1             |
| MANOR DRIVE SOUTH                         | 0       | 11      | 1             |
| MANSFIELD STREET                          | 11      | 13      | <u>'</u><br>1 |
| MARCH STREET                              | 12      | 18      | 15            |

|                                  | 2004/05 | 2005/06 | 2006/07 |
|----------------------------------|---------|---------|---------|
| MARGARET STREET CUL DE SAC       | 2       | 0       | 1       |
| MARGARET STREET                  | 52      | 66      | 48      |
| MARKET STREET                    | 16      | 19      | 34      |
| MARKHAM CRESCENT                 | 24      | 15      | 21      |
| MARKHAM STREET                   | 66      | 32      | 45      |
| MARLBOROUGH GROVE                | 14      | 16      | 18      |
| MARYGATE LANE                    | 7       | 1       | 1       |
| MARYGATE                         | 441     | 234     | 283     |
| MAYFIELD GROVE                   | 0       | 1       | 0       |
| MELBOURNE STREET                 | 67      | 41      | 24      |
| MELROSEGATE                      | 1       | 3       | 1       |
| MERCHANTGATE                     | 1       | 2       | 2       |
| MICKLEGATE                       | 357     | 366     | 267     |
| MILL LANE                        | 6       | 5       | 2       |
| MILL STREET                      | 1       | 4       | 3       |
| MILLFIELD AVENUE                 | 0       | 2       | 2       |
| MILLFIELD LANE                   | 0       | 1       | 1       |
| MILLFIELD ROAD                   | 9       | 13      | 22      |
| MILNER STREET                    | 4       | 16      | 3       |
| MINSTER YARD                     | 1       | 0       | 2       |
| MOATSIDE COURT                   | 12      | 28      | 13      |
| MONKGATE BETWEEN 3-5 INC YARD    | 14      | 19      | 24      |
| MONKGATE CLOISTERS               | 15      | 6       | 18      |
| MONKGATE                         | 183     | 112     | 131     |
| MONKS CROSS DRIVE                | 24      | 0       | 0       |
| MONKS CROSS LINK ROAD - CLEARWAY | 10      | 1       | 0       |
| MONKS CROSS ROUNDABOUT           | 3       | 0       | 0       |
| MOSS STREET                      | 58      | 71      | 82      |
| MOUNT EPHRAIM                    | 13      | 13      | 4       |
| MOUNT VALE                       | 1       | 0       | 0       |
| MURRAY STREET                    | 0       | 5       | 5       |
| MURROUGH WILSON PLACE            | 2       | 8       | 10      |
| MURTON LANE - CLEARWAY           | 34      | 52      | 36      |
| MUSEUM STREET                    | 7       | 3       | 5       |
| NAVIGATION ROAD                  | 19      | 31      | 45      |
| NELSON STREET                    | 11      | 26      | 34      |
| NELSON'S LANE                    | 0       | 2       | 0       |
| NESSGATE                         | 2       | 1       | 1       |
| NEVILLE STREET                   | 21      | 23      | 36      |
| NEVILLE TERRACE                  | 20      | 14      | 11      |
| NEW STREET                       | 15      | 20      | 17      |
| NEW WALK TERRACE                 | 27      | 13      | 19      |
| NEWBOROUGH STREET                | 9       | 8       | 9       |
| NEWBY TERRACE                    | 1       | 3       | 0       |
| NEWTON TERRACE                   | 20      | 11      | 6       |
| NICHOLAS GARDENS                 | 2       | 1       | 2       |
| NICHOLAS STREET                  | 0       | 2       | 0       |
| NORFOLK STREET                   | 16      | 19      | 13      |
| NORTH MOOR ROAD                  | 1       | 0       | 0       |

|                          | 2004/05 | 2005/06 | 2006/07 |
|--------------------------|---------|---------|---------|
| NORTH PARADE             | 43      | 55      | 22      |
| NORTH STREET ACCESS ROAD | 0       | 11      | 17      |
| NORTH STREET             | 597     | 690     | 583     |
| NUNMILL STREET           | 17      | 27      | 19      |
| NUNNERY LANE             | 30      | 15      | 2       |
| NUNTHORPE AVENUE         | 5       | 5       | 6       |
| NUNTHORPE GROVE          | 2       | 0       | 0       |
| NUNTHORPE ROAD           | 118     | 62      | 55      |
| OAK RISE                 | 3       | 1       | 4       |
| OAK TREE LANE - HAXBY    | 0       | 1       | 0       |
| OGLEFORTH                | 10      | 2       | 0       |
| OLD MOOR LANE            | 1       | 0       | 0       |
| OXFORD STREET            | 5       | 0       | 0       |
| PALMER LANE              | 53      | 56      | 65      |
| PARAGON STREET           | 9       | 4       | 0       |
| PARK CRESCENT            | 19      | 15      | 23      |
| PARK GROVE               | 38      | 31      | 41      |
| PARK LANE                | 2       | 4       | 6       |
| PARK STREET              | 27      | 28      | 41      |
| PARLIAMENT STREET        | 216     | 99      | 114     |
| PASTON WALK              | 2       | 0       | 1       |
| PAVEMENT                 | 19      | 28      | 30      |
| PEAR TREE COURT          | 1       | 0       | 3       |
| PEASHOLME GREEN          | 19      | 15      | 21      |
| PECKITT STREET           | 69      | 59      | 42      |
| PENLEYS GROVE STREET     | 87      | 39      | 17      |
| PERCY STREET             | 3       | 0       | 0       |
| PERCY'S LANE             | 22      | 34      | 25      |
| PETER LANE               | 1       | 8       | 11      |
| PETERSWAY                | 1       | 5       | 7       |
| PICCADILLY               | 614     | 585     | 416     |
| PILGRIM STREET           | 12      | 2       | 2       |
| POPLAR STREET            | 0       | 4       | 6       |
| POPPLETON ROAD           | 2       | 10      | 9       |
| PORTLAND STREET          | 101     | 68      | 54      |
| POSTERN CLOSE            | 11      | 6       | 18      |
| PRECENTOR'S COURT        | 18      | 10      | 10      |
| PRICE STREET             | 1       | 0       | 1       |
| PRICES LANE              | 5       | 4       | 3       |
| PRIORY STREET            | 165     | 72      | 69      |
| PROSPECT TERRACE         | 38      | 31      | 11      |
| QUEEN ANNES ROAD         | 76      | 69      | 51      |
| QUEEN STREET             | 0       | 3       | 6       |
| QUEEN STREET SLIP ROAD   | 40      | 32      | 34      |
| QUEEN VICTORIA STREET    | 1       | 6       | 2       |
| QUEENS STAITH            | 397     | 389     | 285     |
| QUEENS STAITH ROAD       | 21      | 40      | 27      |
| RAILWAY TERRACE          | 5       | 0       | 0       |
| RAILWAY VIEW             | 1       | 2       | 0       |

| REDENESS STREET  REGENT STREET  10 112 5 6 14 REGENT STREET  110 112 5 6 14 REGENT STREET  111 12 6 6 17 14 6 RECHARDSON STREET  111 14 6 RECHARDSON STREET  112 14 6 RECHARDSON STREET  113 14 7 5 6 0 2 2 RIVER STREET  114 7 5 5 ROSE STREET  114 7 5 5 ROSE STREET  114 7 5 5 ROSE STREET  115 16 8 8 8 8 8 8 8 8 8 8 8 8 8 8 8 8 8 8  |                              | 2004/05 | 2005/06 | 2006/07 |
|--|------------------------------|---------|---------|---------|
| REGENT STREET 10 10 12 5 SICHARDSON STREET 117 14 6 6 INCHMOND STREET CUL DE SAC 4 1 1 0 OR INCHMOND STREET 1 1 1 0 OR INCHMOND STREET 1 1 1 0 OR INCHMOND STREET 1 1 1 7 7 7 7 7 7 7 7 7 7 7 7 7 7 7 7  | RAMSAY CLOSE                 | 2       | 3       | 1       |
| RICHARDSON STREET ULD E SAC RICHMOND STREET CULD E SAC RICHMOND STREET ROSE STREET ROSE STREET ROSE STREET ROSE STREET ROSE STREET ROSEMARY COURT ROSEMARY COURT ROSEMARY COURT ROSEMARY COURT ROSEMARY PLACE  | REDENESS STREET              | 4       | 6       | 4       |
| RICHMOND STREET CUL DE SAC RICHMOND STREET 6 0 0 2 RICHMOND STREET 6 0 0 2 RICHMOND STREET 1 14 7 5 ROSE STREET 1 14 7 5 ROSE STREET 2 1 14 7 7 ROSEMARY COURT 225 12 19 ROSEMARY COURT 25 12 19 ROSEMARY COURT 25 12 19 ROSEMARY PLACE 16 8 8 ROSSLYN STREET 1 1 0 5 ROSEMARY PLACE 16 8 8 ROSSLYN STREET 1 1 1 0 5 ROUGIER STREET 1 1 1 0 5 ROYAL CHASE 0 0 0 1 RUSSELL STREET 2 26 63 39 SALISBURY TERRACE 7 5 5 SANDACRE COURT 0 0 0 1 SANDRINGHAM STREET 22 25 SCAIFE GARDENS 0 0 0 3 SCAIFE GARDENS 0 0 3 20 SCAIFE GARDENS 0 0 3 20 SCAIFE STREET 2 2 10 13 SCARBOROUGH TERRACE 0 0 4 6 6 SCARCROFT HILL 2 2 25 27 SCARCROFT HILL 2 2 25 27 SCARCROFT ROAD 149 108 108 SCARCROFT ROAD 149 108 108 SCHOOL LARL - HESLINGTON 2 11 0 SCHOOL STREET 9 2 27 SCOTT STREET 9 22 7 SCOTT STREET 1 1 3 SCOND SCHOOL ON SERVENUE 1 1 3 SECOND AVENUE 4 0 0 9 SELDON STREET 9 10 0 9 SELDON STREET 9 10 0 9 SELDON STREET 1 1 0 0 SELDON STREET 1 1 0 0 0 SELDON STREET 1 1 1 0 0 0 SE | REGENT STREET                | 10      | 12      | 5       |
| RICHMOND STREET CUL DE SAC RICHMOND STREET RICHERT RICHERTET ROSE STREET ROSE STREET ROSE STREET ROSE STREET ROSE STREET ROSEMARY COURT ROSEMARY PLACE ROSEM | RICHARDSON STREET            | 17      | 14      | 6       |
| RICHMOND STREET  |                              | 4       | 1       | 0       |
| RIVER STREET   |                              | 6       | 0       | 2       |
| ROSE STREET 0 0 7 74 ROSEMARY COURT 25 12 19 ROSEMARY PLACE 16 8 8 8 ROSSLYN STREET 1 1 0 5 ROUGHER STREET 1 1 0 5 ROUGHER STREET 1 1 1 0 5 ROUGHER STREET 1 1 1 1 1 2 ROYAL CHASE 0 0 0 1 1 RUSSELL STREET 26 63 39 SALISBURY TERRACE 7 5 5 3 SANDACRE COURT 0 0 0 1 1 SANDACRE COURT 0 0 0 1 3 SCAFE GARDENS 0 0 3 2 SCAIFE STREET 2 1 1 0 13 SCARBOROUGH TERRACE 0 0 4 6 6 SCARCROFT HILL 2 2 25 27 SCARCROFT HILL 3 2 2 25 27 SCARCROFT HOLD 1 1 4 1 1 4 1 1 SCARCROFT ROAD 149 108 102 SCHOOL LANE - HESLINGTON 2 1 11 0 0 SCHOOL STREET 9 2 2 11 0 0 SCHOOL STREET 1 1 0 0 0 0 SELDON STREET 1 1 1 1 1 1 0 0 0 SELDON ROAD 1 1 1 1 1 1 1 1 1 1 1 1 1 1 1 1 1 1 1  |                              | 14      |         | 5       |
| ROSEMARY PLACE ROSEMARY PLACE ROSELYN STREET 1 1 0 5 ROSLYN STREET 1 1 0 5 ROSLYN STREET 1 1 0 5 ROUGIER STREET 1 1 1 0 5 ROUGIER STREET 1 1 1 0 5 ROUGIER STREET 1 1 1 0 6 ROSLYN STREET 1 1 1 0 7 ROYAL CHASE 1 0 0 0 1 1 RUSSELL STREET 2 6 63 39 SALISBURY TERRACE 3 7 5 5 3 SALISBURY TERRACE 3 7 5 5 3 SANDACRE COURT 0 0 0 1 SANDRINGHAM STREET 2 2 25 SCAIFE GARDENS 0 3 2 SCAIFE STREET 2 1 10 13 SCARROPENS 0 3 2 SCAIFE STREET 2 10 13 SCARROROUGH TERRACE 0 4 6 SCARCROFT HIL 2 2 25 27 SCARCROFT HIL 2 2 25 27 SCARCROFT HIL 2 2 25 27 SCARCROFT LANE 1 4 1 SCARCROFT ROAD 1 149 108 102 SCHOOL LANE - HESLINGTON 2 1 11 00 SCHOOL STREET 9 2 22 7 SCOTT STREET 9 2 22 7 SCOTT STREET 1 23 62 32 SECOND AVENUE 4 0 0 0 SELDON GROAD 0 9 10 SELDON STREET 0 0 0 7 SEVERUS STREET 1 1 0 0 SELDON STREET 1 1 1 0 0 SEVERUS STREET 1 1 0 0 SKELDER |                              | 0       | 7       | 74      |
| ROSEMARY PLACE ROSSLYN STREET 1 0 0 5 ROSSLYN STREET 1 1 0 0 5 ROUGIER STREET 1 1 1 1 2 ROYAL CHASE 0 0 0 1 RUSSELL STREET 2 26 63 33 SALISBURY TERRACE 3 7 5 3 SALISBURY TERRACE 7 7 5 3 SALISBURY TERRACE 7 7 5 3 SANDACRE COURT 0 0 0 1 SANDACRE COURT 2 2 25 20 SCAIFE GARDENS 0 3 2 SCAIFE STREET 2 1 10 13 SCARBOROUGH TERRACE 0 0 4 6 SCARROFT HILL 2 2 25 27 SCARCROFT HILL 2 2 25 27 SCARCROFT HILL 3 2 2 25 27 SCARCROFT LANE 1 1 4 11 SCARGOROTE ROAD 1 149 108 102 SCHOOL LANE - HESLINGTON 2 111 00 SCHOOL STREET 9 22 7 SCOTT STREET 1 123 62 32 SECOND AVENUE 4 0 0 0 9 10 SELDON STREET 5 0 9 10 SELDON STREET 1 1 3 SEVERUS STREET 1 1 1 3 SEVERUS STREET 1 1 1 3 SEVERUS STREET 1 1 0 0 SIMBALK LANE - BISHOPTHORPE 0 1 1 0 0 SIMBALK LANE - BISHOPTHORPE 0 1 0 0 SIKE DERGATE 1 1 1 0 0 SIKE D |                              | 25      |         | 19      |
| ROUSLYN STREET ROUGIER STREET ROUGIER STREET ROUGIER STREET ROYAL CHASE  0 0 0 1 RUSSELL STREET 26 63 39 SALISBURY TERRACE 7 5 3 SALISBURY TERRACE 7 7 5 3 SANDAIGHAM STREET 22 25 20 SCAIFE GARDENS 0 3 22 SCAIFE GARDENS 0 4 6 SCARGROFT HILL 2 2 25 27 SCARGROFT LANE 1 4 1 2 8 SCARCROFT LANE 1 1 4 1 SCARGROFT ROAD SCHOOL LANE - HESLINGTON 2 111 08 102 SCHOOL STREET 9 22 7 SCOTT STREET 123 62 32 SECOND AVENUE 4 0 0 SELDON STREET 9 10 0 9 110 SELDON STREET 1 1 3 62 SEVERUS STREET 1 1 3 62 SEVERUS STREET 1 1 0 0 0 SELDON STREET 1 1 0 0 0 SKELDER  |                              |         |         | 8       |
| ROUGIER STREET  ROYAL CHASE  0 0 0 1  RUSSELL STREET  26 63 393  SALISBURY TERRACE  7 5 3  SANDACRE COURT  0 0 0 1  SANDRINGHAM STREET  22 25 20  SCAIFE ARDENS  0 0 3 2  SCAIFE STREET  22 10 13  SCARBOROUGH TERRACE  0 0 4 6  SCARCROFT HILL  2 2 5 27  SCARCROFT HILL  2 2 5 27  SCARCROFT HANE  1 1 4 1  SCARCROFT HANE  1 1 4 0 0  SCHOOL LANE - HESLINGTON  2 11 00  SCHOOL STREET  1 23 62 32  SECOND AVENUE  4 0 0 0  SELDON STREET  1 1 1 1 3  SEVERUS AVENUE  1 1 1 1 3  SEVERUS AVENUE  1 1 1 1 3  SEVERUS STREET  1 1 0 0 0  SELDON STREET  1 1 0 0 0  SEVERUS STREET  1 1 0 0 0  SELDON STREET  1 1 0 |                              | 1       |         | 5       |
| ROYAL CHASE  RUSSELL STREET  26 63  38  SALISBURY TERRACE  7 5 3  SANDACRE COURT  0 0 0  1  SANDRINGHAM STREET  22 25  20  SCAIFE GARDENS  0 3 2  SCAIFE STREET  2 10 13  SCARBOROUGH TERRACE  3 2 25  27  SCARCROFT HILL  2 2 25  27  SCARCROFT LANE  1 4 1  2 25  SCARCROFT LANE  1 1 4 1  SCARCROFT ROAD  SCHOOL LANE - HESLINGTON  CHOOL STREET  9 22 77  SCOTT STREET  9 22 77  SCOTT STREET  123 62  SECOND AVENUE  5 2 10  SELDON BROAD  SELDON ROAD  SELDON STREET  0 0 0 77  SEVERBUS AVENUE  1 1 1 3  SEVERBUS ATREET  1 1 0 0 0 77  SEVERBUS ATREET  1 1 0 0 0 0 77  SEVERBUS ATREET  1 1 0 0 0 0 77  SEVERBUS ATREET  1 1 0 0 0 0 77  SEVERBUS ATREET  1 1 0 0 0 0 77  SEVERBUS ATREET  1 1 0 0 0 0 77  SEVERBUS ATREET  1 1 0 0 0 0 77  SEVERBUS ATREET  1 1 0 0 0 0 77  SEVERBUS ATREET  1 1 0 0 0 0 77  SEVERBUS ATREET  1 1 0 0 0 0 77  SEVERBUS ATREET  1 1 0 0 0 0 0 77  SEVERBUS ATREET  1 1 0 0 0 0 0 77  SEVER |                              | 14      |         |         |
| RUSSELL STREET   |                              |         |         | 1       |
| SALISBURY TERRACE       7       5       3         SANDACRE COURT       0       0       0       1         SANDRINGHAM STREET       22       25       20       2         SCAIFE GARDENS       0       3       2       2       25       27       10       13       3       2       2       26       27       10       13       3       2       2       55       27       10       13       3       2       2       25       27       10       13       3       2       2       25       27       10       13       3       2       2       25       27       27       2       25       27       22       25       27       2       25       27       2       25       27       2       25       27       2       21       1       1       4       1       1       4       1       1       1       4       1       1       2       2       2       7       3       3       2       2       2       7       3       3       2       2       2       3       2       2       2       3       3       3       2       3   |                              |         |         | 39      |
| SANDACRE COURT       0       0       1         SANDRINGHAM STREET       22       25       20         SCAIFE GARDENS       0       3       2         SCAIFE STREET       2       10       13         SCARBOONUGH TERRACE       0       4       6         SCARCROFT HILL       2       25       27         SCARCROFT LANE       1       4       1       4       1         SCARCROFT ROAD       149       108       102       5       22       27       22       27       27       30       3       22       27       27       30   |                              |         |         |         |
| SANDRINGHAM STREET       22       25       20         SCAIFE GARDENS       0       3       2         SCAIFE STREET       2       10       13         SCARBOROUGH TERRACE       0       4       6         SCARCROFT HILL       2       25       27         SCARCROFT HOAD       149       108       102         SCHOOL LANE - HESLINGTON       2       111       0       0         SCHOOL STREET       9       22       7         SCOTT STREET       9       22       7         SCOOD AVENUE       4       0       0         SELDON ROAD       0       9       10         SELDON STREET       0       0       7         SEVERUS STREET       1       1       1         SEVERUS STREET       16       14       4         SHAWS TERRACE       4       4       11       1         SILVER STREET       1       0       0       1       0         SILVER STREET       1       0       0       1       0       0       1       0       1       0       1       0       1       0       0       1       0       0  |                              | -       | ì       | <u></u> |
| SCAIFE GARDENS       0       3       2         SCAIFE STREET       2       10       13         SCARBOROUGH TERRACE       0       4       6         SCARCROFT HILL       2       25       27         SCARCROFT LANE       1       4       1       4       1         SCARCROFT ROAD       149       108       102       102       11       0       0       102       SCHOOL LANE - HESLINGTON       2       11       0       0       5CHOOL STREET       9       22       7       2       11       0       0       0       2       11       0       0       0       2       11       0       0       0       2       2       1       0       0       2       2       1       0       0       2       2       1       0       0       2       2       2       3       2       2       2       3       2       2       2       3       2       2       2       3       2       2       2       3       2       3       2       2       3       2       3       2       3       2       3       3       4       4       4 <t< td=""><td></td><td></td><td>-</td><td>1</td></t<>   |                              |         | -       | 1       |
| SCAIFE STREET       2       10       13         SCARBOROUGH TERRACE       0       4       6         SCARROFT HILL       2       25       27         SCARCROFT LANE       1       4       1         SCARCROFT ROAD       149       108       102         SCHOOL LANE - HESLINGTON       2       11       0         SCHOOL STREET       9       22       7         SCOTT STREET       123       62       32         SECOND AVENUE       4       0       0         SELDON FREET       0       0       9       10         SEVERUS AVENUE       1       1       1       3         SEVERUS STREET       16       14       4       4       4       11       1       3       3       3       12       4       4       11       1       3       3       1       4       4       4       11       1       3       3       1       6       4       4       4       11       1       3       3       1       6       4       4       4       11       1       3       3       16       1       4       4       1       1<  |                              |         | 1       |         |
| SCARBOROUGH TERRACE       0       4       6         SCARCROFT HILL       2       25       27         SCARCROFT LANE       1       4       1         SCARCROFT ROAD       149       108       102         SCHOOL LANE - HESLINGTON       2       111       0         SCHOOL STREET       9       22       7         SCOTT STREET       123       62       32         SECOND AVENUE       4       0       0         SELDON STREET       0       0       9       10         SELDON STREET       0       0       7       5         SEVERUS AVENUE       1       1       3       3         SEVERUS STREET       16       14       4       4       4       11       3         SEVERUS STREET       1       0       0       0       7       7       5       2       2       1       1       1       3       3       1       4       4       4       11       1       3       3       1       6       14       4       11       1       0       0       0       0       0       0       0       0       0       0  |                              |         |         |         |
| SCARCROFT HILL         2         25         27           SCARCROFT LANE         1         4         1           SCARCROFT ROAD         149         108         102           SCHOOL LANE - HESLINGTON         2         11         0           SCHOOL STREET         9         22         7           SCOTT STREET         123         62         32           SECOND AVENUE         4         0         0           SELDON ROAD         0         9         10           SEVERUS AVENUE         1         1         3           SEVERUS STREET         16         14         4           SILVER STREET         16         14         4           SILVER STREET         1         0         0           SILWER STREET         1         0         0           SILWER STREET         1         0         0           SKELDERGATE         3         3         3           SILINGSBY GROVE         2         2         2           SMALES STREET         2         3         19           SOUTH ESPLANADE         27         39         30           SOUTH ESPLANADE         3         3  |                              |         |         |         |
| SCARCROFT LANE       1       4       1         SCARCROFT ROAD       149       108       102         SCHOOL LANE - HESLINGTON       2       11       0         SCHOOL STREET       9       22       7         SCOTT STREET       123       62       32         SECOND AVENUE       4       0       0         SELDON ROAD       0       9       10         SEVERUS AVENUE       1       1       1       3         SEVERUS AVENUE       1       1       1       3         SEVERUS STREET       16       14       4       4       4       11       1       3       3       3       2       1       1       1       3       3       3       1       6       1       4       4       4       11       1       3       3       1       4       4       4       11       1       3       3       1       4       4       4       11       1       3       3       1       6       1       4       4       4       11       1       0       0       0       0       0       1       0       0       0       0   |                              |         |         |         |
| SCARCROFT ROAD       149       108       102         SCHOOL LANE - HESLINGTON       2       11       0         SCHOOL STREET       9       22       7         SCOTT STREET       123       62       32         SECOND AVENUE       4       0       0         SELDON STREET       0       9       10         SELDON STREET       0       0       7         SEVERUS AVENUE       1       1       1       3         SEVERUS STREET       16       14       4       4       11       3         SEVERUS STREET       1       0       7       3       3       8       2       2       1       1       1       3       3       1       1       4       4       4       11       1       3       3       1       1       0       0       0       0       0       0       0       0       0       0       0       0       0       0   |                              | 2       | _ [     | 2/      |
| SCHOOL LANE - HESLINGTON       2       11       0         SCHOOL STREET       9       22       7         SCOTT STREET       123       62       32         SECOND AVENUE       4       0       0         SELDON STREET       0       0       9       10         SELDON STREET       0       0       7         SEVERUS AVENUE       1       1       1       3         SEVERUS STREET       16       14       4         SHAW'S TERRACE       4       4       11       1       0       0         SIM BALK LANE - BISHOPTHORPE       0       1       0       0       0       0       1       0 </td <td></td> <td>1</td> <td>-</td> <td>1</td>  |                              | 1       | -       | 1       |
| SCHOOL STREET       9       22       7         SCOTT STREET       123       62       32         SECOND AVENUE       4       0       0         SELDON GOAD       0       9       10         SEVERUS AVENUE       1       1       1         SEVERUS STREET       16       14       4         SHAW'S TERRACE       4       4       11         SILVER STREET       1       0       0         SIM BALK LANE - BISHOPTHORPE       0       1       0         SKELDERGATE       34       35       16         SLINGSBY GROVE       2       2       2       7         SMALES STREET       22       38       19         SOUTH ESPLANADE       27       39       30         SOUTHLANDS ROAD       86       92       116         SPEOLULATION STREET       4       20       29         SPEN LANE       3       3       2         SPENCER STREET       8       7       6  |                              | 149     |         |         |
| SCOTT STREET       123       62       32         SECOND AVENUE       4       0       0         SELDON ROAD       0       9       10         SELDON STREET       0       0       0         SEVERUS AVENUE       1       1       1       3         SEVERUS STREET       16       14       4         SHAW'S TERRACE       4       4       11       0       0       1       0       0       1       10       0       1         |                              | 2       |         | 0       |
| SECOND AVENUE       4       0       0         SELDON ROAD       0       9       10         SELDON STREET       0       0       7         SEVERUS AVENUE       1       1       1       3         SEVERUS STREET       16       14       4         SHAW'S TERRACE       4       4       11       0       0         SIM BALK LANE - BISHOPTHORPE       0       1       0       0       0       0       1       0       0       0       0       0       1       0       0       0       1       0       0       0       1       0  |                              |         |         |         |
| SELDON ROAD       0       9       10         SELDON STREET       0       0       7         SEVERUS AVENUE       1       1       1       3         SEVERUS STREET       16       14       4         SHAW'S TERRACE       4       4       11       0       0         SILVER STREET       1       0        0  | SCOTT STREET                 | 123     |         |         |
| SELDON STREET       0       0       7         SEVERUS AVENUE       1       1       1       3         SEVERUS STREET       16       14       4         SHAW'S TERRACE       4       4       11       0       0         SILVER STREET       1       0        0       0       0       0       0       0       0       0       0       0       0       0       0       0       0        0       0       0       0       0       0       0       0       0       0       0       0       0       0       0        0       0       0       0       0       0       0       0       0       0       0       0       0       0       0        0       0       0       0       0       0       0       0       0       0       0 <td< td=""><td>SECOND AVENUE</td><td></td><td></td><td>0</td></td<>  | SECOND AVENUE                |         |         | 0       |
| SEVERUS AVENUE       1       1       1       3         SEVERUS STREET       16       14       4         SHAW'S TERRACE       4       4       11         SILVER STREET       1       0       0         SIM BALK LANE - BISHOPTHORPE       0       1       0         SKELDERGATE       34       35       16         SLINGSBY GROVE       2       2       2       7         SMALES STREET       22       38       19         SOUTH ESPLANADE       27       39       30         SOUTHLANDS ROAD       86       92       116         SPECULATION STREET       4       20       29         SPEN LANE       3       3       2         SPENCER STREET       8       7       6         SPENIGFIELD AVENUE       3       4       2         SPRINGFIELD COURT       2       0       0         SPURRIERGATE       14       31       20         SPURRIERGATE       3       1       6         ST ANDREW PLACE       3       1       6         ST ANDREWGATE       44       33       38  | SELDON ROAD                  |         |         | 10      |
| SEVERUS STREET       16       14       4         SHAW'S TERRACE       4       4       11         SILVER STREET       1       0       0         SIM BALK LANE - BISHOPTHORPE       0       1       0         SKELDERGATE       34       35       16         SLINGSBY GROVE       2       2       2       7         SMALES STREET       22       38       19         SOUTH ESPLANADE       27       39       30         SOUTHLANDS ROAD       86       92       116         SPECULATION STREET       4       20       29         SPEN LANE       3       3       2         SPENCER STREET       8       7       6         SPENINGFIELD AVENUE       3       4       2         SPRINGFIELD COURT       2       0       0         SPURRIERGATE       1       0       0         SPURRIERGATE       1       0       0         ST ANDREW PLACE       3       1       6         ST ANDREWGATE       44       33       38   | SELDON STREET                | 0       | 0       | 7       |
| SHAW'S TERRACE       4       4       1         SILVER STREET       1       0       0         SIM BALK LANE - BISHOPTHORPE       0       1       0         SKELDERGATE       34       35       16         SLINGSBY GROVE       2       2       2       7         SMALES STREET       22       38       19         SOUTH ESPLANADE       27       39       30         SOUTHLANDS ROAD       86       92       116         SPECULATION STREET       4       20       29         SPEN LANE       3       3       2         SPENCER STREET       8       7       6         SPRINGFIELD AVENUE       3       4       2         SPRINGFIELD COURT       2       0       0         SPRINGFIELD ROAD       1       0       0         SPURRIERGATE       14       31       20         ST ANDREW PLACE       3       1       6         ST ANDREWGATE       44       33       38   | SEVERUS AVENUE               | 1       | 1       | 3       |
| SILVER STREET       1       0       0         SIM BALK LANE - BISHOPTHORPE       0       1       0         SKELDERGATE       34       35       16         SLINGSBY GROVE       2       2       2       7         SMALES STREET       22       38       19         SOUTH ESPLANADE       27       39       30         SOUTHLANDS ROAD       86       92       116         SPECULATION STREET       4       20       29         SPEN LANE       3       3       2         SPENCER STREET       8       7       6         SPRINGFIELD AVENUE       3       4       2         SPRINGFIELD COURT       2       0       0         SPRINGFIELD ROAD       1       0       0         SPURRIERGATE       14       31       20         ST ANDREW PLACE       3       1       6         ST ANDREWGATE       44       33       38  | SEVERUS STREET               | 16      | 14      | 4       |
| SIM BALK LANE - BISHOPTHORPE       0       1       0         SKELDERGATE       34       35       16         SLINGSBY GROVE       2       2       2       7         SMALES STREET       22       38       19         SOUTH ESPLANADE       27       39       30         SOUTHLANDS ROAD       86       92       116         SPECULATION STREET       4       20       29         SPEN LANE       3       3       2         SPENCER STREET       8       7       6         SPRINGFIELD AVENUE       3       4       2         SPRINGFIELD COURT       2       0       0         SPRINGFIELD ROAD       1       0       0         SPURRIERGATE       14       31       20         ST ANDREW PLACE       3       1       6         ST ANDREWGATE       44       33       38  | SHAW'S TERRACE               | 4       | 4       | 11      |
| SKELDERGATE       34       35       16         SLINGSBY GROVE       2       2       7         SMALES STREET       22       38       19         SOUTH ESPLANADE       27       39       30         SOUTHLANDS ROAD       86       92       116         SPECULATION STREET       4       20       29         SPEN LANE       3       3       2         SPENCER STREET       8       7       6         SPRINGFIELD AVENUE       3       4       2         SPRINGFIELD COURT       2       0       0         SPRINGFIELD ROAD       1       0       0         SPURRIERGATE       14       31       20         ST ANDREW PLACE       3       1       6         ST ANDREWGATE       44       33       38   | SILVER STREET                | 1       | 0       | 0       |
| SLINGSBY GROVE       2       2       7         SMALES STREET       22       38       19         SOUTH ESPLANADE       27       39       30         SOUTHLANDS ROAD       86       92       116         SPECULATION STREET       4       20       29         SPEN LANE       3       3       2         SPENCER STREET       8       7       6         SPRINGFIELD AVENUE       3       4       2         SPRINGFIELD COURT       2       0       0         SPRINGFIELD ROAD       1       0       0         SPURRIERGATE       14       31       20         ST ANDREW PLACE       3       1       6         ST ANDREWGATE       44       33       38  | SIM BALK LANE - BISHOPTHORPE | 0       | 1       | 0       |
| SMALES STREET       22       38       19         SOUTH ESPLANADE       27       39       30         SOUTHLANDS ROAD       86       92       116         SPECULATION STREET       4       20       29         SPEN LANE       3       3       2         SPENCER STREET       8       7       6         SPRINGFIELD AVENUE       3       4       2         SPRINGFIELD COURT       2       0       0         SPRINGFIELD ROAD       1       0       0         SPURRIERGATE       14       31       20         ST ANDREW PLACE       3       1       6         ST ANDREWGATE       44       33       38   | SKELDERGATE                  | 34      | 35      | 16      |
| SOUTH ESPLANADE       27       39       30         SOUTHLANDS ROAD       86       92       116         SPECULATION STREET       4       20       29         SPEN LANE       3       3       2         SPENCER STREET       8       7       6         SPRINGFIELD AVENUE       3       4       2         SPRINGFIELD COURT       2       0       0         SPRINGFIELD ROAD       1       0       0         SPURRIERGATE       14       31       20         ST ANDREW PLACE       3       1       6         ST ANDREWGATE       44       33       38  | SLINGSBY GROVE               | 2       | 2       | 7       |
| SOUTHLANDS ROAD       86       92       116         SPECULATION STREET       4       20       29         SPEN LANE       3       3       2         SPENCER STREET       8       7       6         SPRINGFIELD AVENUE       3       4       2         SPRINGFIELD COURT       2       0       0         SPRINGFIELD ROAD       1       0       0         SPURRIERGATE       14       31       20         ST ANDREW PLACE       3       1       6         ST ANDREWGATE       44       33       38   | SMALES STREET                | 22      | 38      | 19      |
| SPECULATION STREET       4       20       29         SPEN LANE       3       3       2         SPENCER STREET       8       7       6         SPRINGFIELD AVENUE       3       4       2         SPRINGFIELD COURT       2       0       0         SPRINGFIELD ROAD       1       0       0         SPURRIERGATE       14       31       20         ST ANDREW PLACE       3       1       6         ST ANDREWGATE       44       33       38   | SOUTH ESPLANADE              | 27      | 39      | 30      |
| SPEN LANE       3       3       2         SPENCER STREET       8       7       6         SPRINGFIELD AVENUE       3       4       2         SPRINGFIELD COURT       2       0       0         SPRINGFIELD ROAD       1       0       0         SPURRIERGATE       14       31       20         ST ANDREW PLACE       3       1       6         ST ANDREWGATE       44       33       38  | SOUTHLANDS ROAD              | 86      | 92      | 116     |
| SPEN LANE       3       3       2         SPENCER STREET       8       7       6         SPRINGFIELD AVENUE       3       4       2         SPRINGFIELD COURT       2       0       0         SPRINGFIELD ROAD       1       0       0         SPURRIERGATE       14       31       20         ST ANDREW PLACE       3       1       6         ST ANDREWGATE       44       33       38  | SPECULATION STREET           | 4       | 20      | 29      |
| SPENCER STREET       8       7       6         SPRINGFIELD AVENUE       3       4       2         SPRINGFIELD COURT       2       0       0         SPRINGFIELD ROAD       1       0       0         SPURRIERGATE       14       31       20         ST ANDREW PLACE       3       1       6         ST ANDREWGATE       44       33       38  | SPEN LANE                    | 3       | 3       | 2       |
| SPRINGFIELD AVENUE       3       4       2         SPRINGFIELD COURT       2       0       0         SPRINGFIELD ROAD       1       0       0         SPURRIERGATE       14       31       20         ST ANDREW PLACE       3       1       6         ST ANDREWGATE       44       33       38   |                              |         |         | 6       |
| SPRINGFIELD COURT         2         0         0           SPRINGFIELD ROAD         1         0         0           SPURRIERGATE         14         31         20           ST ANDREW PLACE         3         1         6           ST ANDREWGATE         44         33         38  |                              |         |         | 2       |
| SPRINGFIELD ROAD       1       0       0         SPURRIERGATE       14       31       20         ST ANDREW PLACE       3       1       6         ST ANDREWGATE       44       33       38  |                              |         |         | 0       |
| SPURRIERGATE         14         31         20           ST ANDREW PLACE         3         1         6           ST ANDREWGATE         44         33         38   |                              | 1       |         | 0       |
| ST ANDREW PLACE         3         1         6           ST ANDREWGATE         44         33         38   |                              | 14      |         |         |
| ST ANDREWGATE 44 33 38   |                              |         | 1       | 6       |
|  |                              |         | 33      |         |
|  | ST ANN'S COURT               | 2       | 0       | 0       |

|   | 2004/05 | 2005/06 | 2006/07 |
|---|---------|---------|---------|
| ST BENEDICT ROAD                            | 75      | 167     | 58      |
| ST CLEMENT'S GROVE                          | 0       | 0       | 2       |
| ST DENY'S ROAD                              | 37      | 60      | 35      |
| ST HELEN'S ROAD                             | 0       | 1       | 0       |
| ST HELEN'S SQUARE                           | 14      | 14      | 33      |
| ST JAMES MOUNT                              | 0       | 0       | 3       |
| ST JOHN STREET                              | 62      | 84      | 72      |
| ST JOHN STREET - BACK LANE                  | 2       | 0       | 0       |
| ST JOHNS CRESCENT                           | 9       | 15      | 10      |
| ST LEONARD'S BACK LANE                      | 1       | 3       | 0       |
| ST LEONARD'S PLACE                          | 5       | 2       | 1       |
| ST MARGARETS TERRACE                        | 6       | 4       | 4       |
| ST MARYS                                    | 70      | 46      | 67      |
| ST MARYS LANE                               | 1       | 2       | 6       |
| ST MAURICE'S ROAD                           | 3       | 0       | 0       |
| ST OLAVE'S ROAD                             | 66      | 41      | 73      |
| ST PAUL'S SQUARE                            | 7       | 2       | 4       |
| ST PAUL'S TERRACE                           | 14      | 4       | 1       |
| ST PETER'S GROVE                            | 12      | 5       | 12      |
| ST SAMPSON'S SQUARE                         | 124     | 174     | 191     |
| ST SAVIOURGATE                              | 180     | 227     | 317     |
| ST SAVIOUR'S PLACE                          | 25      | 45      | 28      |
| ST STEPHEN'S ROAD                           | 0       | 1       | 1       |
| ST THOMAS PLACE                             | 33      | 31      | 21      |
| STAMFORD BRIDGE ROAD CLEARWAY - DUNNINGTON  | 89      | 42      | 24      |
| STANLEY STREET                              | 19      | 25      | 32      |
| STATION RISE                                | 3       | 0       | 1       |
| STATION ROAD                                | 1       | 2       | 1       |
| STATION ROAD - HAXBY                        | 0       | 2       | 0       |
| STOCKTON LANE                               | 0       | 2       | 0       |
| SURTEES STREET                              | 3       | 4       | 2       |
| SWANN STREET                                | 25      | 37      | 23      |
| SWINEGATE                                   | 46      | 78      | 108     |
| SYCAMORE PLACE                              | 9       | 12      | 10      |
| SYCAMORE TERRACE                            | 18      | 15      | 16      |
| TADCASTER ROAD                              | 12      | 25      | 5       |
| TANNER ROW MULTI STOREY CAR PARK SERVICE RD | 7       | 8       | 2       |
| TANNER ROW                                  | 31      | 28      | 19      |
| TANNER'S MOAT                               | 104     | 118     | 108     |
| TEA ROOM SQUARE EX LAY BYS                  | 0       | 0       | 2       |
| TECK STREET                                 | 8       | 4       | 1       |
| TELFORD TERRACE                             | 1       | 1       | 9       |
| TERRY AVENUE                                | 6       | 22      | 3       |
| THE AVENUE                                  | 29      | 18      | 12      |
| THE CRESCENT                                | 56      | 68      | 41      |
| THE GREEN ACOMB                             | 2       | 12      | 6       |
| THE LEYES                                   | 0       | 0       | 2       |
| THE MOUNT                                   | 62      | 43      | 24      |

|  | 2004/05 | 2005/06 | 2006/07 |
|--|---------|---------|---------|
| THE ROPEWALK                                 | 1       | 0       | 0       |
| THE STONEBOW                                 | 28      | 56      | 74      |
| THE VILLAGE - HAXBY                          | 0       | 6       | 1       |
| THIEF LANE                                   | 0       | 0       | 1       |
| THORPE STREET                                | 20      | 27      | 55      |
| TOFT GREEN                                   | 387     | 298     | 236     |
| TOWER ST ACCESS RD ST GEORGES FIELD CAR PARK | 0       | 6       | 1       |
| TOWER STREET                                 | 308     | 286     | 183     |
| TOWNEND STREET                               | 47      | 31      | 27      |
| TRAFALGAR STREET                             | 0       | 0       | 4       |
| TRIBUNE WAY                                  | 1       | 12      | 0       |
| TRINITY LANE                                 | 5       | 6       | 12      |
| TUDOR ROAD                                   | 0       | 1       | 10      |
| ULLSWATER                                    | 1       | 0       | 0       |
| UNION TERRACE/CLARENCE STREET LINK ROAD      | 16      | 6       |         |
| UNION TERRACE COACH PARK SERVICE RD          | 1       | 0       | 0       |
| UNION TERRACE                                | 61      | 48      | 39      |
| UNIVERSITY ROAD - HESLINGTON                 | 85      | 66      | 26      |
| UPPER PRICE STREET                           | 21      | 19      | 9       |
| VICTOR STREET                                | 10      | 20      | 23      |
| VICTORIA STREET                              | 10      | 1       | 0       |
| VINE STREET                                  | 87      | 66      | 25      |
| VYNER STREET                                 | 67      | 51      | 57      |
| WAIN'S ROAD                                  | 0       | 1       | 1       |
| WALMGATE                                     | 147     | 338     | 330     |
| WALNUT CLOSE - HESLINGTON                    | 10      | 2       | 330     |
| WALPOLE STREET                               | 41      | 38      | 48      |
| WARD COURT                                   | 0       | 0       | 2       |
|  | 33      | 11      |         |
| WARWICK STREET                               | 0       | 5       | 11<br>1 |
| WATER END WATSON STREET                      | 6       | 7       | 12      |
|  | 2       | 9       | 9       |
| WATSON TERRACE                               | 11      | 17      | 21      |
| WAVERLEY STREET                              | 7       | 17      |         |
| WELLINGTON CTREET                            | 20      | 18      | 8<br>10 |
| WELLINGTON STREET                            | 10      | 37      | 9       |
| WENDOCK TERRACE                              |         |         | 27      |
| WENTWORTH ROAD                               | 0 7     | 16<br>3 | 6       |
| WESLEY PLACE                                 | 1       | 0       | 0       |
| WEST END - STRENSALL                         | 13      | 6       | 7       |
| WEST ESPLANADE                               | 35      | 37      |         |
| WESTMINSTER ROAD                             |         |         | 17      |
| WESTWOOD TERRACE                             | 0       | 0       |         |
| WHENBY GROVE - HUNTINGTON                    |         | 10      | 0       |
| WHIP-MA-WHOP-MA-GATE                         | 48      | 43      | 30      |
| WHITE OPON POAR                              | 0       | 2       | 0       |
| WHITE CROSS ROAD                             | 31      | 33      | 27      |
| WIGGINTON ROAD                               | 56      | 49      | 46      |
| WIGGINTON TERRACE                            | 0       | 16      | 8       |
| WILKINSON WAY                                | 0       | 1       | 0       |

|                                 | 2004/05 | 2005/06 | 2006/07 |
|---------------------------------|---------|---------|---------|
| WILLIAM PLOWS AVENUE            | 0       | 2       | 0       |
| WILLIS STREET                   | 16      | 16      | 11      |
| WILTON RISE                     | 0       | 1       | 1       |
| WINDMILL LANE                   | 0       | 6       | 0       |
| WINDMILL RISE                   | 1       | 1       | 0       |
| WINTERSCALE COURT               | 1       | 0       | 0       |
| WINTERSCALE STREET              | 9       | 7       | 17      |
| WINTERSCALE STREET SERVICE ROAD | 5       | 1       | 3       |
| WOLSLEY STREET                  | 9       | 3       | 2       |
| WOODLEA BANK                    | 0       | 1       | 0       |
| YORK ROAD - SERVICE ROAD        | 3       | 55      | 56      |
| YORK ROAD - ACOMB               | 7       | 37      | 30      |
| YORK ROAD - HAXBY               | 0       | 1       | 0       |

# PCN's Issued for On-Street Parking Contraventions 2006-07

|  | Total  |
|--|--------|
| 01 Parked in a restricted street during prescribed hours                       | 6,155  |
| 02 Parked where waiting and loading/unloading restrictions are in force.       | 509    |
| 05 Parked after the expiry of paid for time                                    | 824    |
| 06 Parked without clearly displaying a valid pay and display ticket            | 1,295  |
| 07 Parked with payment made to extend the stay beyond the initial time         | 1      |
| 15 Parked in a residents' parking space without clearly displaying a pemit     | 4,523  |
| 16 Parked in a permit space without displaying a valid permit                  | 33     |
| 19 Parked in a parking place without clearly displaying a permit or p&d ticket | 99     |
| 21 Parked in a suspended bay/space or part of bay/space                        | 741    |
| 22 Reparked in the same parking place within one hour of leaving               | 0      |
| 23 Parked in a parking place or area not designated for that class of vehicle  | 48     |
| 24 Not parked correctly within the markings of the bay or space                | 12     |
| 25 Parked in loading place during restricted hours without loading             | 1      |
| 30 Parked for longer than permitted  | 261    |
| 40 Parked in a disabled parking place without a valid disabled badge           | 176    |
| 42 Parked in a parking place designated for police vehicles                    | 42     |
| 45 Parked on a taxi rank   | 173    |
| 46 Stopped where prohibited on a clearway                                      | 60     |
| 47 Stopped on a restricted bus stop/stand                                      | 38     |
| 48 Parked in a restricted area outside a school                                | 12     |
| 61 Commercial Vehicle parked on Footway  | 1      |
| TOTALS   | 15,004 |

# Penalty Charge Notice (PCN) Cancellation Reasons 2006-07 (As At April 2007)

|   | Total | % of Cancelled | % of PCN's Issued |
|---|-------|----------------|-------------------|
| Total Cancellations 2006-07   | 5191  | 100.00         | 22.17             |
|   |       |                |                   |
| Cancelled - Pay and Display Ticket - a PCN was issued because there was no ticket displayed in the vehicle. Valid ticket subsequently produced by the motorist. PCN cancelled with a warning to display ticket clearly.   | 1010  | 19.46          | 4.31              |
| Cancelled - Resident Parking Permit - a PCN was issued because no valid permit was displayed in the vehicle whilst it was parked in a resident's permit only parking bay. Valid permit subsequently produced by the motorist. PCN cancelled with a warning to display permit clearly.                                   | 848   | 16.34          | 3.62              |
| Cancelled - DVLA - Unable to establish ownership of vehicle due to DVLA records being out of date or motorist providing evidence that they were not the owner of the vehicle at the time that the PCN was issued.   | 832   | 16.03          | 3.55              |
| <b>Cancelled - Disabled Badge Holder -</b> a PCN was issued because no valid disabled badge was displayed in the vehicle whilst it was parked in a place where only disabled badge holders may park. Valid disabled badge was subsequently produced by motorist. PCN cancelled with a warning to display badge clearly. | 739   | 14.24          | 3.16              |
| <b>Cancelled - Other Reasons -</b> e.g. Mitigating circumstances - the motorist agrees that the PCN was correctly issued but provides sufficient mitigating circumstances for cancellation to be considered.  | 467   | 9.00           | 1.99              |
| Cancelled - Training and Spoiled Penalty Charges including Drive Aways - a PCN was never actually issued because it was used for training purposes OR because the motorist drove off before a penalty charge could be issued.   | 431   | 8.30           | 1.84              |
| <b>Cancelled - Attendant Error -</b> for example wrong vehicle registration or location entered on PCN.   | 199   | 3.83           | 0.85              |

| Cancelled - Foreign Vehicle or Driver - Driver is foreign and has not paid the PCN. Cannot be legally pursued in their own country for a PCN that is issued in UK.   | 160 | 3.08 | 0.68 |
|--|-----|------|------|
| Cancelled - Clerical Errors - errors and/or delays made when dealing with correspondence.  | 110 | 2.12 | 0.47 |
| Cancelled - Car Park Permit Holders - a PCN was issued because no valid permit was displayed in the vehicle whilst it was parked in a council car park. Valid permit subsequently produced by motorist. PCN Cancelled with a warning to display permit clearly.      | 103 | 1.98 | 0.44 |
| Cancelled - Loading/Unloading - the motorist has provided evidence that, at the time the PCN was issued, an exemption for loading or unloading applied and the motorist was loading or unloading.  | 102 | 1.96 | 0.44 |
| Cancelled - Out of Bay - the vehicle was parked out of a marked bay but the driver had sufficient reason not to be able to park in a bay and was not causing an obstruction to other motorists.  | 41  | 0.79 | 0.18 |
| <b>Cancelled - Vehicle Broken Down</b> - the motorist has provided evidence that, at the time the PCN was issued, the vehicle had a mechanical problem that prevented it from being moved and the vehicle was subsequently moved within a reasonable amount of time. | 40  | 0.77 | 0.17 |
| Cancelled - Illness of Driver or Passengers - the motorist has provided medical evidence that the driver or passenger was unable to return to their vehicle within the time period stipulated.   | 40  | 0.77 | 0.17 |
| Cancelled - Signs and Lines - The signs and/or lines where the PCN was issued were not sufficient for a reasonable motorist to know that they were not allowed to park there, for example the lines may not be sufficiently clear or the sign obscured or incorrect. | 31  | 0.60 | 0.13 |
| Cancelled - Vehicle Stolen & Other Crime - the motorist has provided evidence (e.g. Police incident number) that at the time the PCN was issued the vehicle had been stolen or the driver/passengers had been subject to some other crime.                           | 30  | 0.58 | 0.13 |

| Cancelled - Pay & Display Machine Faults - there is sufficient reasonable doubt to conclude that at the time the PCN was issued the pay and display machine may not have been working correctly.  Cancelled - Appeal Allowed by Parking Adjudicator - the council turned down the representations of the motorist that the PCN was wrongly issued and the motorist subsequently appealed to the national independent | 7     | 0.13 | 0.03 |
|--|-------|------|------|
| adjudicator and was successful in their appeal.  Total of all PCN's Issued 2006-07   | 23418 |      |      |

# PCN's Issued, Cancelled, Written off & Paid in 2006 - 07 (As At April 2007)

|        | Issued | Cancelled | % of Issued | Written<br>Off | Paid  | % of Issued | Paid at<br>Discount<br>Rate | % of Paid | % of Issued | Still Being<br>Pursued | % of<br>Issued |
|--------|--------|-----------|-------------|----------------|-------|-------------|-----------------------------|-----------|-------------|------------------------|----------------|
| Apr-06 | 2343   | 597       | 25.48       | 24             | 1604  | 68.46       | 1291                        | 80.49     | 55.10       | 118                    | 5.04           |
| May-06 | 2145   | 566       | 26.39       | 14             | 1451  | 67.65       | 1206                        | 83.12     | 56.22       | 114                    | 5.31           |
| Jun-06 | 1900   | 485       | 25.53       | 10             | 1295  | 68.16       | 1034                        | 79.85     | 54.42       | 110                    | 5.79           |
| Jul-06 | 1982   | 480       | 24.22       | 3              | 1373  | 69.27       | 1110                        | 80.84     | 56.00       | 126                    | 6.36           |
| Aug-06 | 2186   | 575       | 26.30       | 10             | 1490  | 68.16       | 1238                        | 83.09     | 56.63       | 111                    | 5.08           |
| Sep-06 | 1850   | 398       | 21.51       | 5              | 1318  | 71.24       | 1107                        | 83.99     | 59.84       | 129                    | 6.97           |
| Oct-06 | 2061   | 437       | 21.20       | 0              | 1445  | 70.11       | 1229                        | 85.05     | 59.63       | 179                    | 8.69           |
| Nov-06 | 2368   | 508       | 21.45       | 0              | 1633  | 68.96       | 1388                        | 85.00     | 58.61       | 227                    | 9.59           |
| Dec-06 | 1797   | 366       | 20.37       | 0              | 1231  | 68.50       | 909                         | 73.84     | 50.58       | 200                    | 11.13          |
| Jan-07 | 1533   | 269       | 17.55       | 0              | 1073  | 69.99       | 908                         | 84.62     | 59.23       | 191                    | 12.46          |
| Feb-07 | 1316   | 181       | 13.75       | 0              | 942   | 71.58       | 795                         | 84.39     | 60.41       | 193                    | 14.67          |
| Mar-07 | 1937   | 329       | 16.99       | 0              | 1176  | 60.71       | 1068                        | 90.82     | 55.14       | 432                    | 22.30          |
| Total  | 23418  | 5191      | 22.17       | 66             | 16031 | 68.46       | 13283                       | 82.86     | 56.72       | 2130                   | 9.10           |

Note - Written Off means that the PCN has been passed to a Bailiff company but they have been unable to obtain any money from the owner of the vehicle, either because they cannot trace the owner or because the owner has insufficient funds to pay the PCN.